CURRICULUM

Ex libris universitates albertaensis



Universal Bindery Ltd.

BOOKBINDING - GOLD LETTERING
Edmonton, Alberta







Digitized by the Internet Archive in 2016

CHRONICLES OF CANADA

Edited by George M. Wrong and H. H. Langton in thirty-two volumes

2

THE MARINER OF ST MALO BY STEPHEN LEACOCK

Part I
The First European Visitors







JACQUES CARTIER AT HOCHELAGA, 1535 From a colour drawing by C. W. Jefferys

THE MARINER OF ST MALO

A Chronicle of the Voyages of Jacques Cartier

BY

STEPHEN LEACOCK



TORONTO
GLASGOW, BROOK & COMPANY
1920

Copyright in all Countries subscribing to the Berne Convention

PRESS OF THE HUNTER-ROSE Co., LIMITED, TORONTO

UNIVERSITY LIBRARY
THE UNIVERSITY OF ALBERTA

CONTENTS

									rage
EAR	LY LIF	E	•	•	•	•	•	•	I
THE	FIRST	VOY.	AGE-	NEW	FOUN	DLA	ND A	ND	
	LABRA	DOR	•		•	•	•		12
THE	FIRST	. vc	YAGE	- TH	E G	ULF	OF	ST	
	LAWRI	ENCE	ε,				•	•	25
THE	SECO	D V	OYAG:	E-TH	E ST	LAW	REN	CE	41
THE	SECON	D V	OYAG	E-ST	ADAC	AMC			53
THE	SECON	D V	OYAG1	E—HO	CHEL	AGA			67
THE	SECO	V Q	OYAG	E-W	NTEF	TA S	STA	DA-	
	CONA	•					6	•	79
THE	THIRE	VOY	AGE				•		93
THE	CLOSE	OF	CART	IER'S	CARE	ER	•		105
ITI	VERARY	OF	CART	IER'S	VOYA	GES			113
BIB	LIOGRA	PHI	CAL N	OTE	•				121
IND	EX								123



ILLUSTRATIONS

1	UES CARTIER AT HOCHELAGA, 1535 . Frontis	piece ·							
r	rom a colour-drawing by C. W. Jefferys.								
ĸ	UES CARTIER	ige 2							
1	rom the St Malo portrait.								
ŧ	OF CARTIER'S VOYAGES "	16							
Pı	repared by James White, F.R.G.S.								
į	'GRANDE HERMINE,' 'PETITE HER-								
ļ	MINE,' AND 'EMERILLON' IN THE								
ľ	ST LAWRENCE, 1535 ,,	54							
1	TIER AT HOCHELAGA "	70							
ì	From a painting by Andrew Morris.								
:	FINAL CEREMONY AT QUEBEC,								
	MAY 3, 1536 ,,	90							
-	rom an old engraving.								
	TIER'S MANOR HOUSE AT LIMOILOU,								
-	NEAR ST MALO "	110							
5	From Baxter's 'Memoir of Jacques Cartier.'								



CHAPTER I

EARLY LIFE

the town hall of the seaport of St Malo re hangs a portrait of Jacques Cartier, the at sea-captain of that place, whose name is ociated for all time with the proud title of iscoverer of Canada.' The picture is that a bearded man in the prime of life, standing the deck of a ship, his bent elbow resting on the gunwale, his chin supported by his nd, while his eyes gaze outward upon the stern ocean as if seeking to penetrate its vsteries. The face is firm and strong, with ht-set jaw, prominent brow, and the full, juiring eye of the man accustomed both to ink and to act. The costume marks the a-captain of four centuries ago. A thick bak, gathered by a belt at the waist, enaps the stalwart figure. On his head is the fted Breton cap familiar in the pictures of e days of the great navigators. At the waist, the left side, hangs a sword, and, on the M.St.M.

right, close to the belt, the dirk or poniard the period.

How like or unlike the features of Cart this picture in the town hall may be, we ha no means of telling. Painted probably in 18 it has hung there for more than seventy year and the record of the earlier prints or drawir from which its artist drew his inspiration longer survives. We know, indeed, that ancient map of the eastern coast of American made some ten years after the first of Cartie voyages, has pictured upon it a group figures that represent the landing of t navigator and his followers among the India of Gaspé. It was the fashion of the time attempt by such decorations to make ma vivid. Demons, deities, mythological figur and naked savages disported themselves alo the borders of the maps and helped to decora unexplored spaces of earth and ocean. Of the sort is the illustration on the map in question But it is generally agreed that we have no rig to identify Cartier with any of the figures the scene, although the group as a who undoubtedly typifies his landing upon the seacoast of Canada.

There is rumour, also, that the Nation Library at Paris contains an old print



JACQUES CARTIER

Γrom the St Malo portrait

dine ghange aire at properties a cree at properties a cree at properties and the cree are and the cree are at the cree are at

, K.

ier, who appears therein as a bearded passing from the prime of life to its ine. The head is slightly bowed with the the of years, and the face is wanting in that yestion of unconquerable will which is the inating feature of the portrait of St Malo. Is is the picture that appears in the form medallion, or ring-shaped illustration, in the than one of the modern works upon the adventurer. But here again we have proofs of identity, for we know nothing of origin of the portrait.

uriously enough an accidental discovery recent years seems to confirm in some ree the genuineness of the St Malo portrait. ere stood until the autumn of 1908, in the nch-Canadian fishing village of Cap-dessiers, near the mouth of the St Lawrence, house of very ancient date. Precisely how it was no one could say, but it was said to the oldest existing habitation of the settlent. Ravaged by perhaps two centuries wind and weather, the old house afforded little shelter against the boisterous gales I the bitter cold of the rude climate of the If. Its owner decided to tear it down, and doing so he stumbled upon a startling covery. He found a dummy window that,

generations before, had evidently been but over and concealed. From the cavity the disclosed he drew forth a large wooden m dallion, about twenty inches across, with the portrait of a man carved in relief. Here again are the tufted hat, the bearded face, ar the features of the picture of St Malo. O the back of the wood, the deeply grave initials J. C. seemed to prove that the imag which had lain hidden for generations behin the woodwork of the old Canadian house indeed that of the great discoverer. Besid the initials is carved the date 1704. Th wooden medallion would appear to have one figured as the stern shield of some Frence vessel, wrecked probably upon the Gaspé coast As it must have been made long before the S Malo portrait was painted, the resemblance d the two faces perhaps indicates the existence d some definite and genuine portrait of Jacque Cartier, of which the record has been lost.

It appears, therefore, that we have the right to be content with the picture which hangs is the town hall of the seaport of St Malo. If is does not show us Cartier as he was,—and whave no absolute proof in the one or the other direction,—at least it shows us Cartier as homight well have been, with precisely the face

nd bearing which the hero-worshipper would ead into the character of such a discoverer.

The port of St Malo, the birthplace and the Some of Cartier, is situated in the old province f Brittany, in the present department of Illet-Vilaine. It is thus near the lower end of he English Channel. To the north, about orty miles away, lies Jersey, the nearest of he Channel Islands, while on the west surges he restless tide of the broad Atlantic. The ituation of the port has made it a nursery of ardy seamen. The town stands upon a little romontory that juts out as a peninsula into he ocean. The tide pours in and out of he harbour thus formed, and rises within the arbour to a height of thirty or forty feet. The ude gales of the western ocean spend themelves upon the rocky shores of this Breton oast. Here for centuries has dwelt a race of dventurous fishermen and navigators, whose laring is unsurpassed by any other seafaring leople in the world.

The history, or at least the legend, of the own goes back ten centuries before the time of Cartier. It was founded, tradition tells us, y a certain Aaron, a pilgrim who landed here with his disciples in the year 507 A.D., and sought shelter upon the sea-girt pro-

montory which has since borne the name of the Aaron's Rock. Aaron founded a settlement to the same place came, about twenty year a later, a bishop of Castle Gwent, with a small be band of followers. The leader of this floor was known as St Malo, and he gave his name of to the seaport.

But the religious character of the first settle ment soon passed away. St Malo became it famous as the headquarters of the corsairs of the northern coast. These had succeeded the Vikings of an earlier day, and they showe a hardihood and a reckless daring equal that of their predecessors. Later on, in more settled times, the place fell into the hands of the fishermen and traders of northern France When hardy sailors pushed out into the Atlantic ocean to reach the distant shores of America St Malo became a natural port and place of outfit for the passage of the western sea.

Jacques Cartier first saw the light in the year 1491. The family has been traced bac to a grandfather who lived in the middle of the fifteenth century. This Jean Cartier, of Quartier, who was born in St Malo in 1428 took to wife in 1457 Guillemette Baudoin of the four sons that she bore him, Jamet, the eldest, married Geseline Jansart, and of the latest took to warried Geseline Jansart to wa

re children the second one, Jacques, rose to leatness as the discoverer of Canada. There little to chronicle that is worth while of le later descendants of the original stock. cques Cartier himself was married in 1519 Marie Katherine des Granches. Her father as the Chevalier Honoré des Granches, high nstable of St Malo. In all probability he stood few degrees higher in the social scale of the riod than such plain seafaring folk as the Artier family. From this, biographers have rught to prove that, early in life, young coues Cartier must have made himself a table person among his townsmen. But e plain truth is that we know nothing of the rcumstances that preceded the marriage, and we only the record of 1519 on the civil register St Malo: 'The nuptial benediction was reived by Jacques Cartier, master-pilot of the ert of Saincte-Malo, son of Jamet Cartier d of Geseline Jansart, and Marie Katherine Is Granches, daughter of Messire Honoré des anches, chevalier of our lord the king, and instable of the town and city of Saint-Malo.' Cartier's marriage was childless, so that he Ift no direct descendants. But the branches of e family descended from the original Jean Artier appear on the registers of St Malo,

Saint Briac, and other places in some profusion during the sixteenth and seventeenth centuries. The family seems to have died out although not many years ago direct descendant of Pierre Cartier, the uncle of Jacques, were still surviving in France.

It is perhaps no great loss to the world tha we have so little knowledge of the ancestor and relatives of the famous mariner. It is however, deeply to be deplored that, beyon the record of his voyages, we know so little of Jacques Cartier himself. We may take for granted that he early became a sailo Brought up at such a time and place, he coul hardly have failed to do so. Within a fee at years after the great discovery of Columbus the Channel ports of St Malo and Dieppe wer sending forth adventurous fishermen to pl their trade among the fogs of the Great Bank of the New Land. The Breton boy, whom w may imagine wandering about the crowde wharves of the little harbour, must have hear it su strange tales from the sailors of the new dis coveries. Doubtless he grew up, as did a the seafarers of his generation, with the extent pectation that at any time some fortuna adventurer might find behind the coasts an islands now revealed to Europe in the wester the half-fabled empires of Cipango and hay. That, when a boy, he came into actual tact with sailors who had made the Atlantic age is not to be questioned. We know that too the Pensée of Dieppe had crossed to coast of Newfoundland and that this adventible was soon followed by the sailing of other than ships for the same goal.

We have, however, no record of Cartier and actual doings until we find his name in an ry on the baptismal register of St Malo. stood as godfather to his nephew, Etienne uel, the son of his sister Jehanne. Strangely ough, this proved to be only the first of a at many sacred ceremonies of this sort in ich he took part. There is a record of more in fifty baptisms at St Malo in the next ty-five years in which the illustrious mariner d some share; in twenty-seven of them he

peared as a godfather.
What voyages Cartier actually made before suddenly appears in history as a pilot of the ng of France and the protégé of the high miral of France we do not know. This sition in itself, and the fact that at the time his marriage in 1519 he had already the rank master-pilot, would show that he had made the Atlantic voyage. There is some faint

evidence that he had even been to Brazil, flinty in the account of his first recorded voyage cqu makes a comparison between the maize Canada and that of South America; and hris those days this would scarcely have occurred to a writer who had not seen both plants ash which he spoke. 'There groweth likewise so runs the quaint translation that appears Hakluyt's Voyages, 'a kind of Millet as b as peason [i.e. peas] like unto that which groweth in Bresil.' And later on, in the account of his second voyage, he repeats the reference to Brazil; then 'goodly and larg fields' which he saw on the present site Montreal recall to him the millet fields Brazil. It is possible, indeed, that not on had he been in Brazil, but that he had carrie a native of that country to France. In baptismal register of St Malo is recorded the christening, in 1528, of a certain 'Catherine Brezil,' to whom Cartier's wife stood god mother. We may, in fancy at least, suppos that this forlorn little savage with the rega title was a little girl whom the navigator, after the fashion of his day, had brought home a living evidence of the existence of the strang lands that he had seen.

Out of this background, then, of uncer

nty and conjecture emerges, in 1534, eques Cartier, a master-pilot in the prime of now sworn to the service of His Most ristian Majesty Francis I of France, and out to undertake on behalf of his illustrious aster a voyage to the New Land.

CHAPTER II

THE FIRST VOYAGE—NEWFOUNDLAND AND LABRADOR

IT was on April 20, 1534, that Jacques Cartier sailed out of the port of St Malo on his first voyage in the service of Francis I. Before leaving their anchorage the commander, the sailing-masters, and the men took an oath, administered by Charles de Mouy, vice-admiral of France, that they would behave themselves truly and faithfully in the service of the Most Christian King. The company were borne in two ships, each of about sixty tons burden, and numbered in all sixty-one souls.

The passage across the ocean was pleasant. Fair winds, blowing fresh and strong from the east, carried the clumsy caravels westward on the foaming crests of the Atlantic surges. Within twenty days of their departure the icebound shores of Newfoundland rose before their eyes. Straight in front of them was Cape Bonavista, the 'Cape of Happy Vision,' already

known and named by the fishermen-explorers, who had welcomed the sight of its projecting headlands after the weary leagues of unbroken But approach to the shore was impossible. The whole coastline was blocked with the 'great store of ice' that lay against it. The ships ran southward and took shelter in a little haven about five leagues south of the cape, to which Cartier gave the name St Catherine's Haven, either in fond remembrance of his wife. or, as is more probable, in recognition of the help and guidance of St Catherine, whose natal day, April 30, had fallen midway in his voyage. The harbourage is known to-day as Catalina, and lies distant, as the crow flies. about eighty miles north-westward of the present city of St John's in Newfoundland. Here the mariners remained ten days, 'looking for fair weather,' and engaged in mending and 'dressing' their boats.

At this time, it must be remembered, the coast of Newfoundland was, in some degree, already known. Ships had frequently passed through the narrow passage of Belle Isle that separates Newfoundland from the coast of Labrador. Of the waters, however, that seemed to open up beyond, or of the exact relation of the Newfoundland coastline to the

N

was known. It might well be that the inner was known. It might well be that the inner waters behind the inhospitable headlands of the Belle Isle would prove the gateway to the great be empires of the East. Cartier's business at any the rate was to explore, to see all that could be seen, and to bring news of it to his royal the master. This he set himself to do, with the persevering thoroughness that was the secret of his final success. He coasted along the shore from cape to cape and from island to island, sounding and charting as he went, and laying down the bearing of the compass of from point to point. It was his intent, good replied as he was, that those who sailed after him the should find it easy to sail on these coasts.

From St Catherine's Harbour the ships of sailed on May 21 with a fine off-shore wind is that made it easy to run on a course almost due in north. As they advanced on this course the mainland sank again from sight, but presently they came to an island. It lay far out in the sea, and was surrounded by a great upheaval of jagged and broken ice. On it and around it they saw so dense a mass of birds that no one, declares Cartier, could have believed it who had not seen it for himself. The birds were as in

rge as jays, they were coloured black and hite, and they could scarcely fly because of hite small wings and their exceeding fatness. The modern enquirer will recognize, perhaps, a great auk which once abounded on the last, but which is now extinct. The sailors led large numbers of the birds, and filled to boats with them. Then the ships sailed rejoicing from the Island of Birds with six trels full of salted provisions added to their press. Cartier's Island of Birds is the Funk and of our present maps.

The ships now headed west and north to me into touch with land again. To the eat surprise of the company they presently et a huge polar bear swimming in the open a, and evidently heading for the tempting ores of the Island of Birds. The bear was is great as any cow and as white as a swan.' he sailors lowered boats in pursuit, and ptured 'by main force' the bear, which pplied a noble supper for the captors. 'Its sh,' wrote Cartier, 'was as good to eat as y heifer of two years.'

The explorers sailed on westward, changing eir course gradually to the north to follow e broad curve of the Atlantic coast of New-undland. Jutting headlands and outlying

capes must have alternately appeared ar disappeared on the western horizon. May found the navigators off the entrance of Belli Isle. After four hundred years of maritin progress, the passage of the narrow strait the progress, the passage of the narrow strait the separates Newfoundland from Labrador remains still rough and dangerous, even for the great steel ships of to-day. We can imaging how forbidding it must have looked to Cartical and his companions from the decks of the small storm-tossed caravels. Heavy gales from the west came roaring through the strai Great quantities of floating ice ground to an fro under the wind and current. So storm was the outlook that for the time being the passage seemed impossible. But Cartier wa not to be baulked in his design. He can anchor at the eastern mouth of the strait, what is now the little harbour of Kirpo (Carpunt), and there day after day, stormboun by the inclement weather, he waited unt June 9. Then at last he was able to depar hoping, as he wrote, 'with the help of Go to sail farther.'

Having passed through the Strait of Bell Isle, Cartier crossed over to the northern coas Two days of prosperous sailing with fair wind carried him far along the shore to a distant

NEWFOUNDLAND AND LABRADOR 17

more than a hundred miles west of the strance of the Strait of Belle Isle. Whether actually touched on his way at the island we known as Belle Isle is a matter of doubt. The passed an island which he named Statherine, and which he warned all mariners avoid because of dangerous shoals that lay bout it. We find his track again with cerinty when he reaches the shelter of the Port Castles. The name was given to the anchorge by reason of the striking cliffs of basaltic ck, which here give to the shore something of a appearance of a fortress. The place still ears the name of Castle Bay.

Sailing on to the west, Cartier noted the glitterg expanse of Blanc Sablon (White Sands), still
nown by the name received from these first
plorers. On June 10 the ships dropped
nchor in the harbour of Brest, which lies on
the northern coast of the Gulf of St Lawrence
nong many little islands lining the shore.
This anchorage seems to have been known
ready in Cartier's time, and it became afterards a famous place of gathering for the
rench fishermen. Later on in the sixteenth
entury a fort was erected there, and the winter
ttlement about it is said to have contained at
the time as many as a thousand people. But

N

its prosperity vanished later, and the fort has been abandoned before the great conflict has begun between France and Great Britain for the possession of North America. Cartier secure wood and water at Brest. Leaving his ship there for the time being, he continued his wes ward exploration in his boats.

The careful pilot marked every striking feature of the coast, the bearing of the heard lands and the configuration of the many island which stud these rock-bound and inhospitable shores. He spent a night on one of the sislands, and the men found great quantities of ducks' eggs. The next day, still sailing to the west, he reached so fine an anchorage that he was induced to land and plant a cross there in honour of St Servan. Beyond the again was an island 'round like an oven.' Still farther on he found a great river, as he though it, which came sweeping down from the highlands of the interior.

As the boats lay in the mouth of the river there came bearing down upon them a greatishing ship which had sailed from the French port of La Rochelle, and was now seekin vainly for the anchorage of Brest. Cartier careful observations now bore fruit. He and his men went in their small boats to the fishing

p and gave the information needed for the vigation of the coast. The explorers still essed on towards the west, till they reached blace which Cartier declared to be one of the lest harbours of the world, and which he called eques Cartier Harbour. This is probably water now known as Cumberland Harbour. e forbidding aspect of the northern shore d the adverse winds induced Cartier to ect his course again towards the south, to mainland, as he thought, but really to island of Newfoundland; and so he now ened back with his boats to rejoin the ships. le company gathered safely again at Brest Sunday, June 14, and Cartier caused a ass to be sung.

During the week spent in exploring the north ore, Cartier had not been very favourably pressed by the country. It seemed barren d inhospitable. It should not, he thought, called the New Land, but rather stones d wild crags and a place fit for wild beasts. le soil seemed worthless. 'In all the rth land,' said he, 'I did not see a cartand of good earth. To be short, I believe at this was the land that God allotted to lin.' From time to time the explorers had lught sight of painted savages, with heads adorned with bright feathers and with bodi clad in the skins of wild beasts. They we roving upon the shore or passing in light boa made of bark among the island channels the coast. 'They are men,' wrote Cartier, 'an indifferent good stature and bigness, but it is the coast. wild and unruly. They wear their hair tie on the top like a wreath of hay and put wooden pin within it, or any other such thir instead of a nail, and with them they bir certain birds' feathers. They are clothed with beasts' skins as well the men as women, but that the women go somewhat straighter ar closer in their garments than the men do, wit their waists girded. They paint themselv with certain roan colours. Their boats a made with the bark of birch trees, with the which they fish and take great store of seal and, as far as we could understand since out coming thither, that is not their habitation, but they come from the mainland out of hotte countries to catch the said seals and other necessaries for their living.'

There has been much discussion as to the savages. It has been thought by some the they were a southern branch of the Eskimo by others that they were Algonquin Indian who had wandered eastward from the

awrence region. But the evidence goes to how that they belonged to the lost tribe of he 'Red Indians' of Newfoundland, the race which met its melancholy fate by deliberate and ruthless destruction at the hands of the whites. Cabot had already seen these people n his voyage to the coast, and described hem as painted with 'red ochre.' Three of hem he had captured and taken to England s an exhibit. For two hundred years after he English settlement of Newfoundland, these Red Indians' were hunted down till they were destroyed. 'It was considered meritorius,' says a historian of the island, 'to shoot Red Indian. To "go to look for Indians" ame to be as much a phrase as to "look or partridges." They were harassed from ost to post, from island to island: their unting and fishing stations were unscrupupusly seized by the invading English. They vere shot down without the least provocation, r captured to be exposed as curiosities to the abble at fairs in the western towns of Christian ingland at twopence apiece.' So much for he ill-fated savages among whom Cartier lanted his first cross.

On June 15, Cartier, disappointed, as we have een, with the rugged country that he found on

N

the northern shore, turned south again to pic us up the mainland, as he called it, of Newfound Sailing south from Brest to a distance of about sixty miles, he found himself on the same day off Point Rich on the west coast of New 18 foundland, to which, from its appearance, him gave the name of the Double Cape. For thre days the course lay to the south-west along the shore. The panorama that was unfolded to the eve of the explorer was cheerless. The win blew cold and hard from the north-east. The weather was dark and gloomy, while through the rifts of the mist and fog that lay heavy of the face of the waters there appeared only forbidding and scarcely habitable coast. Loven lands with islands fringed the shore. Behin them great mountains, hacked and furrowe in their outline, offered an uninviting prospect H There was here no Eldorado such as, farthe south, met the covetous gaze of a Cortez or Pizarro, no land of promise luxuriant with the vegetation of the tropics such as had greete the eyes of Columbus at his first vision of the Indies. A storm-bound coast, a relentles climate and a reluctant soil—these were the treasures of the New World as first known to the discoverer of Canada.

For a week Cartier and his men lay off the

ast. The headland of Cape Anguille marks approximate southward limit of their exration. Great gales drove the water in a irl of milk-white foam among the rocks that e the foot of this promontory. Beyond this int they saw nothing of the Newfoundland bre, except that, as the little vessels vainly ed to beat their way to the south against the ce storms, the explorers caught sight of a cond great promontory that appeared before em through the mist. This headland Cartier led Cape St John. In spite of the difficulty Itracing the storm-set path of the navigators, is commonly thought that the point may be Intified as Cape Anguille, which lies about enty-five miles north of Cape Ray, the southst 'corner' of Newfoundland.

Had Cartier been able to go forward in the ection that he had been following, he would we passed out between Newfoundland and pe Breton island into the open Atlantic, d would have realized that his New Land s, after all, an island and not the maind of the continent. But this discovery was reved for his later voyage. He seems, indeed, when he presently came to the islands at lie in the mouth of the Gulf of St Lawnce, to have suspected that a passage here

lay to the open sea. Doubtless the set of th wind and current revealed it to the traine instinct of the pilot. 'If it were so,' he wrote 'it would be a great shortening as well of th time as of the way, if any perfection could b found in it.' But it was just as well that h did not seek further the opening into th Atlantic. By turning westward from th 'heel' of Newfoundland he was led to dis cover the milder waters and the more fortunat lands which awaited him on the further sid of the Gulf.

CHAPTER III

THE FIRST VOYAGE—THE GULF OF ST LAWRENCE

On June 25 Cartier turned his course away from Newfoundland and sailed westward into what appeared to be open sea. But it was not long before he came in sight of land again. About sixty miles from the Newfoundland shore and thirty miles east from the Magdalen Islands, two abrupt rocks rise side by side from the sea; through one of them the beating surf has bored a passage, so that to Cartier's eye, as his ships hove in sight of them, the rocks appeared as three. At the present time a lighthouse of the Canadian government casts its rays from the top of one of these rocky islets, across the tossing waters of the Gulf. Innumerable sea-fowl encircled the isolated spot and built their nests so densely upon the rocks as to cover the whole of the upper surface. At the base of one of these Bird Rocks Cartier stopped his ships in their westward course, and his men killed great numbers of the birds so easily that he declared he could have filled thirty boats with them in an hour.

The explorers continued on their way, and a sail of a few hours brought them to an island like to none that they had yet seen. After the rock-bound coast of the north it seemed. indeed, a veritable paradise. Thick groves of splendid trees alternated with beautiful glades and meadow-land, while the fertile soil of the island, through its entire length of about six miles, was carpeted with bright flowers, blossoming peas, and the soft colours of the wild rose. 'One acre of this land,' said Cartier, 'is worth more than all the New Land.' The ships lay off the shore of the island all night and replenished the stores of wood and water. The land abounded with game; the men of St Malo saw bears and foxes, and, to their surprise they saw also great beasts that basked upon the shore, with 'two great teeth in their mouths like elephants.' One of these walruses,-for such they doubtless were,-was chased by the sailors, but cast itself into the sea and disappeared. We can imagine how, through the long twilight of the June evening, the lovely scene was loud with the voices

of the exultant explorers. It was fitting that Cartier should name this island of good omen after his patron, the Seigneur de Brion, admiral of France. To this day the name Brion Island,—corrupted sometimes to Byron Island,—recalls the landing of Jacques Cartier.

From this temporary halting-place the ships sailed on down the west coast of the Magdalen Islands. The night of June 28 found them it anchor off Entry Island at the southern end of the group. From here a course laid to the south-west brought the explorers into sight of Prince Edward Island. This they supposed to be, of course, the mainland of the reat American continent. Turning towards the north-west, the ships followed the outline of the coast. They sailed within easy sight of the shore, and from their decks the explorer and his companions were able to admire the uxuriant beauty of the scene. Here again was a land of delight: 'It is the fairest land,' wrote Cartier, 'that may possibly be seen, full of goodly meadows and trees.' All that it lacked was a suitable harbour, which the explorers sought in vain. At one point a shallow river an rippling to the sea, and here they saw savages crossing the stream in their canoes. but they found no place where the ship could be brought to anchor.

July I found the vessels lying off th northern end of Prince Edward Island. Her they lowered the boats, and searched th shore-line for a suitable anchorage. As the rowed along a savage was seen running upor the beach and making signs. The boats wer turned towards him, but, seized with a sudder panic, he ran away. Cartier landed a boa and set up a little staff in the sand with woollen girdle and a knife, as a present for the fugitive and a mark of good-will.

It has been asserted that this landing on point called Cap-des-Sauvages by Cartier, in memory of the incident, took place on the New Brunswick shore. But the weight of evidence is in favour of considering that North Cape in Prince Edward Island deserves the honour As the event occurred on July I, some writer have tried to find a fortunate coincidence in the landing of the discoverer of Canada on it soil on the day that became, three hundred and thirty-three years later, Dominion Day, Bu the coincidence is not striking. Cartier had already touched Canadian soil at Brest, which is at the extreme end of the Quebec coast, and on the Magdalen Islands.

Cartier's boats explored the northern end of Prince Edward Island for many miles. All that he saw delighted him. 'We went that day on shore,' he wrote in his narrative, 'in four places, to see the goodly sweet and smelling trees that were there. We found them to be cedars, yews, pines, white elms, ash, willows, with many other sorts of trees to us unknown, but without any fruit. The grounds where no wood is are very fair, and all full of peason [peas], white and red gooseberries, strawberries. blackberries, and wild corn, even like unto rye, which seemed to have been sowed and ploughed. This country is of better temperature than any other land that can be seen, and very hot. There are many thrushes, stockdoves, and other birds. To be short, there wanteth nothing but good harbours.'

On July 2, the ships, sailing on westward from the head of Prince Edward Island, came in sight of the New Brunswick coast. They had thus crossed Northumberland Strait, which separates the island from the mainland. Cartier, however, supposed this to be merely a deep bay, extending inland on his left, and named it the Bay of St Lunario. Before him on the northern horizon was another headland, and to the left the deep triangular bay known

now as Miramichi. The shallowness of the water and the low sunken aspect of the shore led him to decide, rightly, that there was to be found here no passage to the west. It was his hope, of course, that at some point on his path the shore might fold back and disclose to him the westward passage to the fabled empires of the East. The deep opening of the Chaleu Bay, which extended on the left hand as the ships proceeded north, looked like such ar opening. Hopes ran high, and Cartier named the projecting horn which marks the southern side of the mouth of the bay the Cape of Good Hope. Like Vasco da Gama, when he rounded South Africa, Cartier now thought that he had found the gateway of a new world. The cheer name has, however, vanished from the map in favour of the less striking one of Point Miscou

Cartier sailed across the broad mouth of the bay to a point on the north shore, now known as Port Daniel. Here his ships lay at anchor till July 12, in order that he might carry on

in boats, the exploration of the shore.

On July 6, after hearing mass, the first boat with an exploring party set forth and almost immediately fell in with a great number of savages coming in canoes from the southern shore. In all there were some forty or fifty canoes

The Indians, as they leaped ashore, shouted and made signs to the French, and held up skins on sticks as if anxious to enter into trade. But Cartier was in no mind to run the risk of closer contact with so numerous a company of savages. The French would not approach the fleet of canoes, and the savages, seeing this, began to press in on the strangers. For a moment affairs looked threatening. Cartier's boat was surrounded by seven canoes filled with painted, gibbering savages. But the French had a formidable defence. A volley of musket shots fired by the sailors over the heads of the Indians dispersed the canoes in rapid flight. Finding, however, that no harm was done by the strange thunder of the weapons, the canoes came flocking back again, their occupants making a great noise and gesticulating wildly. They were, however, nervous, and when, as they came near, Cartier's men let off two muskets they were terrified; 'with great haste they began to flee, and would no more follow us.' But the next day after the boat had returned to the ships, the savages came near to the anchorage, and some parties landed and traded together. The Indians had with them furs which they offered gladly in exchange for the knives and

iron tools given them by the sailors. Cartie presented them also with 'a red hat to give unto their captain.' The Indians seemed delighted with the exchange. They danced about on the shore, went through strange ceremonies in pantomime and threw sea water over their heads. 'They gave us, wrote Cartier, 'whatsoever they had, no keeping anything, so that they were constrained to go back again naked, and made us signs that the next day they would come again and bring more skins with them.'

Four more days Cartier lingered in the bay Again he sent boats from the ships in the hope of finding the westward passage, but to his great disappointment and grief the search was fruit less. The waters were evidently landlocked and there was here, as he sadly chronicled, not thoroughfare to the westward sea. He menatives in large numbers. Hundreds of then—men, women, and children—came in their canoes to see the French explorers. They brought cooked meat, laid it on little pieces of wood, and, retreating a short distance, invited the French to eat. Their manner was as of those offering food to the gods who have descended from above. The women among them, coming fearlessly up to the explorers

troked them with their hands, and then lifted hese hands clasped to the sky, with every ign of joy and exultation. The Indians, as lartier saw them, seemed to have no settled nome, but to wander to and fro in their canoes, aking fish and game as they went. Their and appeared to him the fairest that could be seen, level as a pond; in every opening of the forest he saw wild grains and berries, roses and fragrant herbs. It was, indeed, a land of promise that lay basking in the sunhine of a Canadian summer. The warmth ed Cartier to give to the bay the name it still bears—Chaleur.

On July 12 the ships went north again. Their progress was slow. Boisterous gales irove in great seas from the outer Gulf. At times the wind, blowing hard from the north, shecked their advance and they had, as best they could, to ride out the storm. The sky was lowering and overcast, and thick mist and fog frequently enwrapped the ships. The 16th saw them driven by stress of weather into Gaspé Bay, where they lay until the 25th, with so dark a sky and so violent a storm raging over the Gulf that not even the daring seamen of St Malo thought it wise to venture out.

Here again they saw savages in great numbers, but belonging, so Cartier conclude to a different tribe from those seen on the ba below. 'We gave them knives,' he wrot 'combs, beads of glass, and other trifles small value, for which they made many sign of gladness, lifting their hands up to heaver dancing and singing in their boats.' The appeared to be a miserable people, in the lowest stage of savagery, going about pract cally naked, and owning nothing of any valu except their boats and their fishing-nets. H
noted that their heads were shaved except for a tuft 'on the top of the crown as long as horse's tail.' This, of course, was the 'scal lock,' so suggestive now of the horrors call Indian warfare, but meaning nothing to the explorer. From its presence it is suppose that the savages were Indians of the Huron Iroquois tribe. Cartier thought, from their destitute state, that there could be no poore people in the world.

Before leaving the Bay of Gaspé, Cartie planted a great wooden cross at the entrance of the harbour. The cross stood thirty feet high and at the centre of it he hung a shield with three fleurs-de-lis. At the top was carved in ancient lettering the legend, 'VIVE LE ROY DE

RANCE.' A large concourse of savages stood bout the French explorers as they raised the ross to its place. 'So soon as it was up,' writes artier, 'we altogether kneeled down before hem, with our hands towards heaven yielding rod thanks: and we made signs unto them, hewing them the heavens, and that all our alvation depended only on Him which in hem dwelleth; whereat they shewed a great dmiration, looking first at one another and hen at the cross.'

The little group of sailors kneeling about he cross newly reared upon the soil of Canada s a symbol of the Gospel of Christ and of the overeignty of France, the wondering savages urning their faces in awe towards the summer ky, serene again after the passing storms,-Il this formed an impressive picture, and one hat appears and reappears in the literature of Canada. But the first effect of the cerenony was not fortunate. By a sound instinct he savages took fright; they rightly saw in he erection of the cross the advancing shadow of the rule of the white man. After the French had withdrawn to their ships, the chief of the ndians came out with his brother and his sons o make protest against what had been done. He made a long oration, which the French could not, of course, understand. Pointin shoreward to the cross and making signs, th chief gave it to be understood that the countr belonged to him and his people. He and hi followers were, however, easily pacified by few gifts and with the explanation, conveye by signs, that the cross was erected to mar the entrance of the bay. The French enter tained their guests bountifully with food an drink, and, having gaily decked out two son of the chief in French shirts and red caps they invited these young savages to remain on the ship and to sail with Cartier. The did so, and the chief and the others departe rejoicing. The next day the ships weighe anchor, surrounded by boat-loads of savage who shouted and gesticulated their farewell to those on board.

Cartier now turned his ships to the north east. Westward on his left hand, had h known it, was the opening of the St Lawrence From the trend of the land he supposed, how ever, that, by sailing in an easterly direction he was again crossing one of the great bay of the coast. This conjecture seemed to b correct, as the coastline of the island c Anticosti presently appeared on the horizon From July 27 until August 5 the explorer

nade their way along the shores of Anticosti, which they almost circumnavigated. Sailing irst to the east they passed a low-lying country, lmost bare of forests, but with verdant and nviting meadows. The shore ended at East ape, named by Cartier Cape St Louis, and at his point the ships turned and made their vay north-westward, along the upper shore f the island. On August I, as they advanced, hey came in sight of the mainland of the orthern shore of the Gulf of St Lawrence, a ow, flat country, heavily wooded, with great nountains forming a jagged sky-line. Cartier lad now, evidently enough, come back again o the side of the great Gulf from which he ad started, but, judging rightly that the way o the west might lie beyond the Anticosti oast, he continued on his voyage along that hore. Yet with every day progress became nore difficult. As the ships approached the harrower waters between the west end of Anticosti and the mainland they met powerul tides and baffling currents. The wind, too, had turned against them and blew fiercely rom the west.

For five days the intrepid mariners fought against the storms and currents that checked heir advance. They were already in sight

of what seemed after long searching to be the opening of the westward passage. But the fierce wind from the west so beat against then that the clumsy vessels could make no progres against it. Cartier lowered a boat, and durin two hours the men rowed desperately into the wind. For a while the tide favoured them but even then it ran so hard as to upset one o the boats. When the tide turned matters grev worse. There came rushing down with the wind and the current of the St Lawrence such a turmoil of the waters that the united strength of the thirteen men at the oars could not advance the boats by a stone's-throw. The whole company landed on the island of Anti costi, and Cartier, with ten or twelve men made his way on foot to the west end. Stand ing there and looking westward over the foaming waters lashed by the August storm he was able to realize that the goal of hi search for the coast of Asia, or at least for a open passage to the west, might lie befor him, but that, for the time being, it was beyon his reach.

Turning back, the party rejoined the ship which had drifted helplessly before the winsome twelve miles down the shore. Arrive on board, Cartier called together his sail

ing-master, pilots, and mates to discuss what was to be done. They agreed that the contrary winds forbade further exploration. The season was already late; the coast of France was far away; within a few weeks the great gales of the equinox would be upon them. Accordingly the company decided to turn pack. Soon the ships were heading along the northern shore of the Gulf, and with the boisterous wind behind them were running apidly towards the east. They sailed towards he Newfoundland shore, caught sight of the Double Cape and then, heading north again, ame to Blanc Sablon on August o. Here hey lay for a few days to prepare for the homeward voyage, and on August 15 they vere under way once more for the passage of Belle Isle and the open sea.

'And after that, upon August 15,' so nds Cartier's narrative, 'being the feast of he Assumption of our Lady, after that we had eard service, we altogether departed from the ort of Blanc Sablon, and with a happy and rosperous weather we came into the middle of the sea that is between Newfoundland and irittany, in which place we were tossed and irmoiled three days long with great storms and windy tempests coming from the east,

THE MARINER OF ST MALO

40

which with the aid and assistance of God we suffered: then had we fair weather, and upon the fifth of September, in the said year, we came to the port of St Malo whence we departed.'

T ta or

Mo and jun He run

to to to so frich terr

ques soug he a

CHAPTER IV

THE SECOND VOYAGE-THE ST LAWRENCE

HE second voyage of Jacques Cartier, underiken in the years 1535 and 1536, is the exploit n which his title to fame chiefly rests. In this oyage he discovered the river St Lawrence, isited the site of the present city of Quebec. nd, ascending the river as far as Hochelaga, ras enabled to view from the summit of Iount Royal the imposing panorama of plain nd river and mountain which marks the unction of the St Lawrence and the Ottawa. Ie brought back to the king of France the umour of great countries still to be discovered o the west, of vast lakes and rivers reaching o far inland that no man could say from what ource they sprang, and the legend of a region ich with gold and silver that should rival the erritory laid at the feet of Spain by the conjuests of Cortez. If he did not find the longsought passage to the Western Sea, at least he added to the dominions of France a territory the potential wealth of which, as we now see, was not surpassed even by the riches of Cathay.

de F

The report of Cartier's first voyage, written by himself, brought to him the immediate favour of the king. A commission, issued under the seal of Philippe Chabot, admiral of France, on October 30, 1534, granted to him wide powers for employing ships and men, and for the further prosecution of his dis-He was entitled to engage at the coveries. king's charge three ships, equipped and provisioned for fifteen months, so that he might be able to spend, at least, an entire year in actual exploration. Cartier spent the winter in making his preparations, and in the springtime of the next year (1535) all was ready for the vovage.

By the middle of May the ships, duly manned and provisioned, lay at anchor in the harbour of St Malo, waiting only a fair wind to sail. They were three in number—the Grande Hermine of 120 tons burden; a ship of 60 tons which was rechristened the Petite Hermine, and which was destined to leave its timbers in the bed of a little rivulet beside Quebec, and a small vessel of 40 tons known as the Emerillon or Sparrow Hawk. On the largest of the ships Cartier himself sailed, with Claude

le Pont Briand, Charles de la Pommeraye, and other gentlemen of France, lured now by a spirit of adventure to voyage to the New World. Mace Jalobert, who had married the sister of Cartier's wife, commanded the second ship. Of the sailors the greater part were rained seamen of St Malo. Seventy-four of heir names are still preserved upon a roll of he crew. The company numbered in all one nundred and twelve persons, including the two avages who had been brought from Gaspé in the preceding voyage, and who were now to return us guides and interpreters of the expedition.

Whether or not there were any priests on loard the ships is a matter that is not clear. The titles of two persons in the roll—Dom Fuillaume and Dom Antoine—seem to suggest a priestly calling. But the fact that Cartier made no attempt to baptize the Indians o whom he narrated the truths of the Gospel, and that he makes no mention of priests in connection with any of the sacred ceremonies which he carried out, seem to show that none vere included in the expedition. There is, ndeed, reference in the narrative to the hearing of mass, but it relates probably to the mere eading of prayers by the explorer himself. In one occasion, also, as will appear,

Cartier spoke to the Indians of what his priests had told him, but the meaning of the phrase is doubtful.

Before sailing, every man of the company repaired to the Cathedral Church of St Malo where all confessed their sins and received the benediction of the good bishop of the town This was on the day and feast of Pentecost in 1535, and three days later, on May 19, the ships sailed out from the little harbour and were borne with a fair wind beyond the horizon of the west. But the voyage was by no means as prosperous as that of the year before. The ships kept happily together until May 26. Then they were assailed in mid-Atlantic by furious gales from the west, and were enveloped in dense banks of fog. During a month of buffeting against adverse seas. they were driven apart and lost sight of one another.

Cartier in the Grande Hermine reached the coast of Newfoundland safely on July 7, coming again to the Island of Birds. 'So full of birds it was,' he writes, 'that all the ships of France might be loaded with them, and yet it would not seem that any were taken away.' On the next day the Grande Hermine sailed on through the Strait of Belle Isle

for Blanc Sablon, and there, by agreement, waited in the hope that her consorts might arrive. In the end, on the 26th, the two missing ships sailed into the harbour together. Three days more were spent in making necessary repairs and in obtaining water and other supplies, and on the 29th at sunrise the reunited expedition set out on its exploration of the northern shore. During the first half of August their way lay over the course already traversed from the Strait of Belle Isle to the western end of Anticosti. The voyage along this coast was marked by no event of especial interest. Cartier, as before, noted carefully the bearing of the land as he went along, took soundings, and, in the interest of future pilots of the coast, named and described the chief headlands and landmarks as he passed. found the coast for the most part dangerous and full of shoals. Here and there vast forests extended to the shore, but otherwise the country seemed barren and uninviting.

From the north shore Cartier sailed across to Anticosti, touching near what is now called Charleton Point; but, meeting with head winds, which, as in the preceding year, hindered his progress along the island, he turned to the north again and took shelter in what he called

a 'goodly great gulf full of islands, passages and entrances towards what wind soever you please to bend.' It might be recognized, he said, by a great island that runs out beyone the rest and on which is 'an hill fashione as it were an heap of corn.' The 'goodly gulf' is Pillage Bay in the district of Saguenay and the hill is Mount Ste Geneviève.

From this point the ships sailed again to Anticosti and reached the extreme western cape of that island. The two Indian guide were now in a familiar country. The land in sight, they told Cartier, was a great island south of it was Gaspé, from which country Cartier had taken them in the preceding summer; two days' journey beyond the island towards the west lay the kingdom of Saguenay, a part of the northern coast that stretches westwards towards the land of Canada. The use of this name, destined to mean so much to later generations, here appears for the first time in Cartier's narrative The word was evidently taken from the lip of the savages, but its exact significance had remained a matter of dispute. The most fantastic derivations have been suggested Charlevoix, writing two hundred years later even tells us that the name originated from the act that the Spaniards had been upon the coast before Cartier, looking for mines. Their earch proving fruitless, they kept repeating ca nada (that is 'nothing here') in the caring of the savages, who repeated the vords to the French, thus causing them to uppose this to be the name of the country. There seems no doubt, however, that the vord is Indian, though whether it is from the roquois Kannata, a settlement, or from some erm meaning a narrow strait or passage, it is inpossible to say.

From Anticosti, which Cartier named the sland of the Assumption, the ships sailed cross to the Gaspé side of the Gulf, which he saw on August 16, and which was noted be a land 'full of very great and high hills.' according to the information of his Indian uides, he had now reached the point beyond thich extended the great kingdom of Saguenay. The northern and southern coasts were evitated the property drawing more closely together, and he reat river.

'There is,' wrote Cartier in his narrated ve, 'between the southerly lands and the liter ortherly about thirty leagues distance and theore than two hundred fathoms depth. The said men did, moreover, certify unto us that there was the way and beginning of the great river of Hochelaga, and ready way to Canada which river the farther it went the narrower it came, even unto Canada, and that then there was fresh water which went so far upwards that they had never heard of any man who had gone to the head of it, and that there is no other passage but with small boats.'

The announcement that the waters in which he was sailing led inward to a fresh-water river brought to Cartier not the sense of elation that should have accompanied so great a discovery, but a feeling of disappointment A fresh-water river could not be the westward passage to Asia that he had hoped to find and, interested though he might be in the rumoured kingdom of Saguenay, it was with reluctance that he turned from the waters of the Gulf to the ascent of the great river. Indeed, he decided not to do this until he had tried by every means to find the wished-for opening on the coast of the Gulf. Accordingly he sailed to the northern shore and came to the land among the Seven Islands, which lie near the mouth of the Ste Marguerite river. about eighty-five miles west of Anticosti,-the Round Islands, Cartier called them. Here having brought the ships to a safe anchorage, riding in twenty fathoms of water, he sent the boats eastward to explore the portion of the coast towards Anticosti which he had not yet seen. He cherished a last hope that here, perhaps, the westward passage might open before him. But the boats returned from the expedition with no news other than that of a river flowing into the Gulf, in such volume that its water was still fresh three miles from the shore. The men declared, too, that they had seen 'fishes shaped like horses,' which, so the Indians said, retired to shore at night, and spent the day in the sea. The creatures, no loubt, were walruses.

It was on August 15 that Cartier had eft Anticosti for the Gaspé shore: it was not until the 24th that, delayed by the exploring expeditions of the boats and by heavy fogs and contrary winds, he moved out from the anchorage at the Seven Islands to ascend the St Lawrence. The season was now far advanced. By this time, doubtless, Cartier had realized that the voyage would not result in the discovery of the passage to the East. But, anxious not to return home without having some success to report, he was in any case prepared to winter in the New Land. Even

though he did not find the passage, it wa better to remain long enough to explore th lands in the basin of the great river than t return home without adding anything to th

exploits of the previous voyage.

The expedition moved westward up th St Lawrence, the first week's sail bringin them as far as the Saguenay. On the wa Cartier put in at Bic Islands, and christene them in honour of St John. Finding here bu scanty shelter and a poor anchorage, he wen on without further delay to the Saguenay, th mouth of which he reached on September 1 Here this great tributary river, fed from th streams and springs of the distant north, pour its mighty waters between majestic cliffs int the St Lawrence-truly an impressive sight So vast is the flood that the great stream in it wider reaches shows a breadth of three miles and in places the waters are charted as being more than eight hundred and seventy fee Narrowing at its mouth, it enters the St Lawrence in an angry flood, shortly after passing the vast and frowning rocks of Cap-Eternity and Cape Trinity, rising to a heigh of fifteen hundred feet. High up on the face of the cliffs, Cartier saw growing huge pine trees that clung, earthless, to the naked

water at the river mouth: one of them made bold to approach the ships, and the words of Cartier's Indian interpreters so encouraged its occupants that they came on board. The canoes, so these Indians explained to Cartier, had come down from Canada to fish.

Cartier did not remain long at the Saguenay. On the next day, September 2, the ships resumed their ascent of the St Lawrence. The navigation at this point was by no means easy. The river here feels the full force of the tide, whose current twists and eddies among the great rocks that lie near the surface of the water. The ships lay at anchor that night off Hare Island. As they left their moorings, at dawn of the following day, they fell in with a great school of white whales disporting themselves in the river. Strange fish, indeed, these seemed to Cartier. 'They were headed like greyhounds,' he wrote, 'and were as white as snow, and were never before of any man seen or known.'

Four days more brought the voyagers to an island, a 'goodly and fertile spot covered with fine trees,' and among them so many filbert-trees that Cartier gave it the name Isle-aux-Coudres (the Isle of Filberts), which it still


bears. On September 7 the vessels sailed about thirty miles beyond Isle-aux-Coudres, and came to a group of islands, one of which, extending for about twenty miles up the river, appeared so fertile and so densely covered with wild grapes hanging to the river's edge, that Cartier named it the Isle of Bacchus. He himself, however, afterwards altered the name to the Island of Orleans. These islands, so the savages said, marked the beginning of the country known as Canada.

CHAPTER V

THE SECOND VOYAGE-STADACONA

AT the time when Cartier ascended the St Lawrence, a great settlement of the Huron-Iroquois Indians existed at Quebec. village was situated below the heights, close to the banks of the St Charles, a small tributary of the St Lawrence. Here the lodges of the tribe gave shelter to many hundred people. Beautiful trees-elm and ash and maple and birch, as fair as the trees of Franceadorned the banks of the river, and the open spaces of the woods waved with the luxuriant growth of Indian corn. Here were the winter home of the tribe and the wigwam of the chief. From this spot hunting and fishing parties of the savages descended the great river and wandered as far as the pleasant country of Chaleur Bay. Sixty-four years later, when Champlain ascended the St Lawrence, the settlement and the tribe that formerly occupied the spot had vanished. But in the time of Cartier the Quebec village, under its native name of Stadacona, seems to have been, next to Hochelaga, the most important lodgment of the Huron-Iroquois Indians of the St Lawrence valley.

As the French navigators wandered on the shores of the Island of Orleans, they fell in with a party of the Stadacona Indians. frightened at the strange faces and unwonted dress of the French, would have taken to flight. but Cartier's two Indians, whose names are recorded as Taignoagny and Domagaya, called after them in their own language. Great was the surprise of the natives not only to hear their own speech, but also to recognize in Taignoagny and Domagaya two members of their own tribe. The two guides, so far as we can judge from Cartier's narrative, had come down from the Huron-Iroquois settlements on the St Lawrence to the Gaspé country, whence Cartier had carried them to France. Their friends now surrounded them with tumultuous expressions of joy, leaping and shouting as if to perform a ceremonial of welcome. Without fear now of the French they followed them down to their boats, and brought them a plentiful supply of corn and of the great pumpkins that were ripening in their fields.



THE GRANDE HERMINE, PETITE HERMINE, AND EMERILLON IN THE ST LAWRENCE, 1535

spi see

an kiri Caaca the Caaca the Caaca na an moo caaca upp full woo or a kiri wa ka kiri wa kiri

The news of the arrival of the strangers spread at once through the settlement. To see the ships, canoe after canoe came floating down the river. They were filled with men and women eager to welcome their returned kinsmen and to share in the trinkets which Cartier distributed with a liberal hand. On he next day the chief of the tribe, the lord of Canada, as Cartier calls him, Donnacona by name, visited the French ships. The cerenonial was appropriate to his rank. Twelve anoes filled with Indian warriors appeared ipon the stream. As they neared the ships, it a command from Donnacona, all fell back xcept two, which came close alongside the Emerillon. Donnacona then delivered a powerul and lengthy harangue, accompanied by vondrous gesticulations of body and limbs. The canoes then moved down to the side of he Grande Hermine, where Donnacona spoke vith Cartier's guides. As these savages told im of the wonders they had seen in France, he vas apparently moved to very transports of joy. Jothing would satisfy him but that Cartier hould step down into the canoe, that the chief night put his arms about his neck in sign of velcome. Cartier, unable to rival Donnacona's ratory, made up for it by causing the sailors

hand down food and wine, to the keen delight of the Indians. This being done, the visitors departed with every expression of good-will.

Waiting only for a favourable tide, the ships left their anchorage, and, sailing past the Island of Orleans, cast anchor in the St Charles river, where it flows into the St Lawrence near Ouebec. The Emerillon was left at anchor out in the St Lawrence, in readiness for the continuance of the journey. but the two larger vessels were moored at the point where a rivulet, the Lairet, runs into the St Charles. It was on the left bank of the Lairet that Cartier's fort was presently constructed for his winter occupancy. Some distance across from it, on the other side of the St Charles, was Stadacona itself. Its site cannot be determined with exactitude, but it is generally agreed that it was most likely situated in the space between the present Rue de la Fabrique and the Côte Sainte-Geneviève.

ľ

The Indians were most friendly. When, on September 14, the French had sailed into the St Charles, Donnacona had again met them, accompanied by twenty-five canoes filled with his followers. The savages, by their noisy conduct and strange antics, gave

every sign of joy over the arrival of the French. But from the first Cartier seems to have had his misgivings as to their good faith. He was struck by the fact that his two Indian interpreters, who had rejoined the ranks of their countrymen, seemed now to receive him with a sullen distrust, and refused his repeated invitat ons to re-enter his ships. He asked them whether they were still willing to go on with him to Hochelaga, of which they had told him, and which it was his purpose to visit. The two Indians assented, but their manner was equivocal and inspired Cartier with distrust.

The day after this a great concourse of Indians came again to the river bank to see the strangers, but Donnacona and his immediate followers, including Taignoagny and Domagaya, stood apart under a point of land on the river bank sullenly watching the movements of the French, who were busied in setting out buoys and harbour-marks for their anchorage. Cartier, noticing this, took a few of his sailors, fully armed, and marched straight to where the chief stood. Taignoagny, the interpreter, came forward and entered upon a voluble harangue, telling the French captain that Donnacona was grieved to see him and

his men so fully armed, while he and his people of bore no weapons in their hands. Cartier told Taignoagny, who had been in France, that to macl carry arms was the custom of his country. and that he knew it. Indeed, since Donnacona continued to make gestures of pleasure and it friendship, the explorer concluded that the interpreter only and not the Indian chief was the cause of the distrust. Yet he narrates that before Donnacona left them, 'all his people at once with a loud voice cast out three great cries, a horrible thing to hear.' The Indian war-whoop, if such it was, is certainly not a reassuring sound, but Cartier and Donnacona took leave of one another with repeated assurances of good-will.

Th

The following day, September 16, the Indians came again. About five hundred of them, so Cartier tells us, gathered about the Donnacona, with 'ten or twelve of the chiefest men of the country,' came on board the ships, where Cartier held a great feast for them and gave them presents in accordance with their rank. Taignoagny explained to Cartier that Donnacona was grieved that he was going up to Hochelaga. The river, said the guide, was of no importance, and the journey was not worth while. Cartier's reply

o this protest was that he had been comnanded by his king to go as far as he could go, ut that, after seeing Hochelaga, he would come ack again. On this Taignoagny flatly refused o act as guide, and the Indians abruptly left he ship and went ashore.

Cartier must, indeed, have been perplexed, nd perhaps alarmed, at the conduct of the tadacona natives. It was his policy throughut his voyages to deal with the Indians fairly nd generously, to avoid all violence towards nem, and to content himself with bringing to nem the news of the Gospel and the visible igns of the greatness of the king of France. he cruelties of the Spanish conquerors of the outh were foreign to his nature. The few cts of injustice with which his memory has een charged may easily be excused in the ght of the circumstances of his age. e could not have failed to realize the possiilities of a sudden and murderous onslaught n the part of savages who thus combined a reedy readiness for feasting and presents with sullen and brooding distrust.

Donnacona and his people were back again n the morrow, still vainly endeavouring to issuade the French from their enterprise. hey brought with them a great quantity of eels and fish as presents, and danced and san upon the shore opposite the ships in token of their friendship. When Cartier and his me came ashore, Donnacona made all his people stand back from the beach. He drew in the sand a huge ring, and into this he led the transfer. French. Then, selecting from the ranks do his followers, who stood in a great circles watching the ceremony, a little girl of tell years old, he led her into the ring and presented her to Cartier. After her, two little boys were handed over in the same fashion the assembled Indians rending the air with shouts of exultation. Donnacona, in tru Indian fashion, improved the occasion with long harangue, which Taignoagny interprete to mean that the little girl was the niece the chief and one of the boys the brother the interpreter himself, and that the explore might keep all these children as a gift if h would promise not to go to Hochelaga.

Cartier at once, by signs and speech, offere the children back again, whereupon the other interpreter, Domagaya, broke in and said the the children were given in good-will, and the Donnacona was well content that Carties should go to Hochelaga. The three poor litter savages were carried to the boats, the two

iterpreters wrangling and fighting the while is to what had really been said. But Cartier alt assured that the treachery, if any were ontemplated, came only from one of them, aignoagny. As a great mark of trust he ave to Donnacona two swords, a basin of lain brass and a ewer—gifts which called both renewed shouts of joy. Before the ssemblage broke up, the chief asked Cartier o cause the ships' cannons to be fired, as he ad learned from the two guides that they hade such a marvellous noise as was never eard before.

'Our captain answered,' writes Cartier in is narrative, 'that he was content: and by nd by he commanded his men to shoot off welve cannons into the wood that was hard y the people and the ships, at which noise hey were greatly astonished and amazed, or they thought the heaven had fallen upon hem, and put themselves to flight, howling, rying and shrieking, so that it seemed hell was broken loose.'

Next day the Indians made one more attempt o dissuade Cartier from his journey. Finding hat persuasion and oratory were of no avail, hey decided to fall back upon the supernatural and to frighten the French from their design. Their artifice was transparent enough, but to the minds of the simple savages was calculated to strike awe into the hearts of their visitors. Instead of coming near the ships, as they had done on each preceding day, the Indians secreted themselves in the woods along the shore. There they lay hid for many hours while the French were busied with their preparations for departure. But later in the day when the tide was running swiftly outward the Indians in their canoes came paddling down the stream towards the ships, not, however trying to approach them, but keeping some little distance away as if in expectation of something unusual.

The mystery soon revealed itself. From beneath the foliage of the river bank a cancer shot into the stream, the hideous appearance of its occupants contrasting with the bright autumn tints that were lending their glory to the Canadian woods. The three Indians in the canoe had been carefully made up by their fellows as 'stage devils' to strike horror into Cartier and his companions. They were 'dressed like devils, being wrapped in dog skins, white and black, their faces besmeared as black as any coals, with horns on their heads more than a yard long.' The canoe came

rushing swiftly down the stream, and floated past the ships, the 'devils' who occupied the raft making no attempt to stop, not even turning towards the ships, but counterfeiting, as it were, the sacred frenzy of angry deities. The devil in the centre shouted a fierce tarangue into the air. No sooner did the canoe pass the ships than Donnacona and his praves in their light barques set after it, padlling so swiftly as to overtake the canoe of the 'devils' and seize the gunwale of it in heir hands.

The whole thing was a piece of characterstic Indian acting, viewed by the French with nterest, but apparently without the faintest llarm. The 'devils,' as soon as their boat vas seized by the profane touch of the savages. ell back as if lifeless in their canoe. The ssembled flotilla was directed to the shore. The 'devils' were lifted out rigid and lifeless and carried solemnly into the forest. The eaves of the underbrush closed behind them and they were concealed from sight, but from he deck of the ship the French could still lear the noise of cries and incantations that roke the stillness of the woods. After half n hour Taignoagny and Domagaya issued rom among the trees. Their walk and their

actions were solemnity itself, while their faces simulated the religious ecstasy of men who have spoken with the gods. The caps that they had worn were now placed beneath the folds of their Indian blankets, and their clasped hands were uplifted to the autumn sky Taignoagny cried out three times upon the name of Jesus, while his fellow imitated and kept shouting. 'Iesus! the Virgin Mary

Jacques Cartier!'

Cartier very naturally called to them to know what was the matter; whereupon Taignoagny in doleful tones called out, 'Il news!' Cartier urged the Indian to explain and the guide, still acting the part of one who bears tidings from heaven, said that the great god, Cudragny, had spoken at Hochelaga and had sent down three 'spirits' in the canoe to warn Cartier that he must not tr to come to Hochelaga, because there was se much ice and snow in that country that who ever went there should die. In the face of this awful revelation, Cartier showed a cheer ful and contemptuous scepticism. 'Their god Cudragny,' he said, must be 'a fool and noodle,' and that, as for the cold, Christ would protect his followers from that, if they would but believe in Him. Talgnoagny asked Cartie

if he had spoken with Jesus. Cartier answered no, but said that his priests had done so and that Jesus had told them that the weather would be fine. Taignoagny, hypocrite still, professed a great joy at hearing this, and set off into the woods, whence he emerged presently with the whole band of Indians, singing and dancing. Their plan had failed, but they evidently thought it wiser to offer no further opposition to Cartier's journey, though all refused to go with him.

The strange conduct of Donnacona and his Indians is not easy to explain. It is quite possible that they meditated some treachery towards the French: indeed, Cartier from first to last was suspicious of their intentions, and, as we shall see, was careful after his return to Stadacona never to put himself within their power. To the very end of his voyage he seems to have been of the opinion that if he and his men were caught off their guard, Donnacona and his braves would destroy the whole of them for the sake of their coveted possessions. The stories that he heard now and later from his guides of the horrors of Indian war and of a great massacre at the Bic Islands certainly gave him just grounds for suspicion and counselled prudence. Some writers are agreed, however, that the Indians had no hostile intentions whatever. The new-comer seemed to them wondrous beings, floating on the surface of the water in great winged houses, causing the thunder to roll forth from their abode at will and, more than all, feasting their friends and giving to them such gifts as could only come from heaven. Such guests were too valuable to lose. The Indians knew well of the settlement a Hochelaga, and of the fair country where i lay. They feared that if Cartier once sailed to it, he and his presents—the red caps and the brass bowls sent direct from heaven—would be lost to them for ever.

Be this as it may, no further opposition was offered to the departure of the French. The two larger ships, with a part of the company as guard, were left at their moorings. Cartier in the *Emerillon*, with Mace Jalobert, Claude de Pont Briand, and the other gentlemen of the expedition, a company of fifty in all, set out for Hochelaga.

CHAPTER VI

THE SECOND VOYAGE-HOCHELAGA

NINE days of prosperous sailing carried Cartier in his pinnace from Stadacona to the broad expansion of the St Lawrence, afterwards named Lake St Peter. The autumn scene as the little vessel ascended the stream was one of extreme beauty. The banks of the river were covered with glorious forests resplendent now with the red and gold of the turning leaves. Grape-vines grew thickly on every hand, laden with their clustered fruit. The shore and forest bounded with animal life. The woods were loud with the chirruping of thrushes, goldlinches, canaries, and other birds. Countless locks of wild geese and ducks passed overhead, while from the marshes of the back waters reat cranes rose in their heavy flight over he bright surface of the river that reflected he cloudless blue of the autumn sky.

Cartier was enraptured with the land which had discovered,—'as goodly a country,'

he wrote, 'as possibly can with eye be seer in and all replenished with very goodly trees Here and there the wigwams of the savage dotted the openings of the forest. Often the inhabitants put off from shore in canoe bringing fish and food, and accepting, wit every sign of friendship, the little present which Cartier distributed among them. A one place an Indian chief-' one of the chief lords of the country,' says Cartier-brough two of his children as a gift to the miraculou strangers. One of the children, a little girl eight, was kept upon the ship and went on wit Cartier to Hochelaga and back to Stadacona where her parents came to see her later or The other child Cartier refused to keep becaus ' it was too young, for it was but two or three, vears old.'

At the head of Lake St Peter, Cartie ignorant of the channels, found his progres in the pinnace barred by the sand bars an shallows among the group of islands which here break the flow of the great river. The Indians whom he met told him by signs the Hochelaga lay still farther up-stream, at a distance of three days' journey. Cartier decide to leave the *Emerillon* and to continue on his way in the two boats which he had

brought with him. Claude de Pont Briand and some of the gentlemen, together with twenty mariners, accompanied the leader, while the others remained in charge of the binnace.

Three days of easy and prosperous navigaion was sufficient for the journey, and on October 2, Cartier's boats, having rowed along the shores of Montreal island, landed n full sight of Mount Royal, at some point bout three or four miles from the heart of he present city. The precise location of the anding has been lost to history. It has been hought by some that the boats advanced antil the foaming waters of the Lachine rapids orbade all further progress. Others have it hat the boats were halted at the foot of St Mary's current, and others again that Nun sland was the probable place of landing. What is certain is that the French brought heir boats to shore among a great crowd f assembled savages,—a thousand persons, tartier says,-and that they were received with tumultuous joy. The Indians leaped and sang, their familiar mode of celebrating velcome. They offered to the explorers great huantities of fish and of the bread which they aked from the ripened corn. They brought little children in their arms, making signs for Cartier and his companions to touch them.

As the twilight gathered, the French withdrew to their boats, while the savages, who were loath to leave the spot, lighted huge bonfires on the shore. A striking and weird picture it conjures up before our eyes,-the French sailors with their bronzed and bearded faces, their strange dress and accoutrements. the glare of the great bonfires on the edge of the dark waters, the wild dances of the exultant savages. The romance and inspiration of the history of Canada are suggested by this riotous welcome of the Old World by the New. It meant that mighty changes were pending; the eye of imagination may see in the background the shadowed outline of the spires and steeples of the great city of to-day.

On the next day, October 3, the French were astir with the first light of the morning. A few of their number were left to guard the boats; the others, accompanied by some of the Indians, set out on foot for Hochelaga. Their way lay over a beaten path through the woods. It brought them presently to the tall palisades that surrounded the group of long wooden houses forming the Indian settle-



CARTIER AT HOCHELAGA From a painting by Andrew Morris

m ac vi fo ar U: ev be W tic ye es ga

ment. It stood just below the slope of the mountain, and covered a space of almost two acres. On the map of the modern city this village of Hochelaga would be bounded by the four streets, Metcalfe, Mansfield, Burnside, and Sherbrooke, just below the site of McGill University. But the visit of Cartier is an event of such historic interest that it can best be narrated in the words of his own narrative. We may follow here as elsewhere the translation of Hakluyt, which is itself three hundred years old, and seems in its quaint and picturesque form more fitting than the commoner garb of modern prose.

Our captain [so runs the narrative], the next day very early in the morning, having very gorgeously attired himself, caused all his company to be set in order to go to see the town and habitation of these people, and a certain mountain that is somewhere near the city; with whom went also five gentlemen and twenty mariners, leaving the rest to keep and look to our boats. We took with us three men of Hochelaga to bring us to the place. All along as we went we found the way as well beaten and frequented as can be, the fairest and best country that can

possibly be seen, full of as goodly great oaks as are in any wood in France, under which the ground was all covered over with fair acorns.

After we had gone about four or five miles, we met by the way one of the chiefest lords of the city, accompanied with many more, who, as soon as he saw us, beckoned and made signs upon us, that we must rest in that place where they had made a great fire and so we did. After that we rested ourselves there awhile, the said lord began to make a long discourse. even as we have said above they are accustomed to do in sign of mirth and friendship, showing our captain and all his company a joyful countenance and good will, who gave him two hatchets, a pair of knives and a cross which he made him to kiss, and then put it about his neck, for which he gave our captain hearty thanks. This done, we went along, and about a mile and a half farther, we began to find goodly and large fields full of such corn as the country yieldeth. It is even as the millet of Brazil as great and somewhat bigger than small peason [peas], wherewith they live as we do with ours.

In the midst of those fields is the city

of Hochelaga, placed near and, as it were, joined to a very great mountain, that is tilled round about, very fertile, on the top of which you may see very far. named it Mount Royal. The city Hochelaga is round compassed about with timber, with three courses of rampires stockades, one within another, framed like a sharp spire, but laid across above. The middlemost of them is made and built as a direct line but perpendicular. The rampires are framed and fashioned with pieces of timber laid along on the ground, very well and cunningly joined together after their fashion. This enclosure is in height about two rods. It hath but one gate of entry thereat, which is shut with piles, stakes, and bars. Over it and also in many places of the wall there be places to run along and ladders to get up, all full of stones, for the defence of it.

There are in the town about fifty houses, about fifty paces long, and twelve or fifteen broad, built all of wood, covered over with the bark of the wood as broad as any board, very finely and cunningly joined together. Within the said houses there are many rooms, lodgings and chambers. In the midst of every one there is a great court

in the middle whereof they make their fire.

Such is the picture of Hochelaga as Cartier has drawn it for us. Arrived at the palisade, the savages conducted Cartier and his followers within. In the central space of the stockade was a large square, bordered by the lodges of the Indians. In this the French were halted. and the natives gathered about them, the women, many of whom bore children in their arms, pressing close up to the visitors, stroking their faces and arms, and making entreaties by signs that the French should touch their children.

Then presently [writes Cartier] came the women again, every one bringing a four-square mat in the manner of carpets, and spreading them abroad in that place, they caused us to sit upon them. This done the lord and king of the country was brought upon nine or ten men's shoulders (whom in their tongue they call Agouhanna), sitting upon a great stag's skin, and they laid him down upon the foresaid mats near to the captain, every one beckoning unto us that he was their lord and king. This Agouhanna was a man about fifty years old. He was no whit better

apparelled than any of the rest, only excepted that he had a certain thing made of hedgehogs [porcupines], like a red wreath, and that was instead of his crown. was full of the palsy, and his members shrunk together. After he had with certain signs saluted our captain and all his company, and by manifest tokens bid all welcome, he showed his legs and arms to our captain, and with signs desired him to touch them, and so we did, rubbing them with his own hands; then did Agouhanna take the wreath or crown he had about his head, and gave it unto our captain done, they brought befor him divers diseased men, some blind, some crippled, some lame, and some so old that the hair of their evelids came down and covered their cheeks, and laid them all along before our captain to the end that they might of him be touched. For it seemed unto them that God was descended and come down from heaven to heal them.

Our captain, seeing the misery and devotion of this poor people, recited the Gospel of St John, that is to say, 'IN THE BEGINNING WAS THE WORD,' touching every one that were [sic] diseased, praying to God that it would please Him to open the hearts

of the poor people and to make them know His Holy Word, and that they might receive baptism and christendom. That done, he took a service-book in his hand, and with a loud voice read all the passion of Christ, word by word, that all the standers-by might hear him; all which while this poor people kept silence and were marvellously attentive, looking up to heaven and imitating us in gestures. Then he caused the men all orderly to be set on one side, the women on another, and likewise the children on another, and to the chiefest of them he gave hatchets, to the others knives, and to the women beads and such other small trifles. Then where the children were he cast rings, counters and brooches made of tin, whereat they seemed to be very glad.

Before Cartier and his men returned to their boats, some of the Indians took them up to the top of Mount Royal. Here a magnificent prospect offered itself, then, as now, to the eye. The broad level of the island swept towards the west, luxuriant with yellow corn and autumn foliage. In the distance the eye discerned the foaming waters of Lachine, and the silver bosom of the Lake of the Two

Mountains: 'as fair and level a country,' said Cartier, 'as possibly can be seen, being level, smooth, and very plain, fit to be husbanded and tilled.'

The Indians, pointing to the west, explained by signs that beyond the rapids were three other great falls of water, and that when these were passed a man might travel for three months up the waters of the great river. Such at least Cartier understood to be the meaning of the Indians. They showed him a second stream, the Ottawa, as great, they said, as the St Lawrence, whose north-westward course Cartier supposed must run through the kingdom of Saguenay. As the savages pointed to the Ottawa, they took hold of a silver chain on which hung the whistle that Cartier carried, and then touched the dagger of one of the sailors, which had a handle of copper, yellow as gold, as if to show that these metals, or rather silver and gold, came from the country beyond that river. This, at least, was the way that Cartier interpreted the simple and evident signs that the Indians made. The commentators on Cartier's vovages have ever since sought some other explanation, supposing that no such metals existed in the country. The discovery of the gold and silver deposits

of the basin of the Ottawa in the district of New Ontario shows that Cartier had truly understood the signs of the Indians. If thev had ever seen silver before, it is precisely from this country that it would have come. Cartier was given to understand, also, that in this same region there dwelt another race of savages,

0

C:

ha

it

st

ha

ar

ca

in

all

WE

SO

Sa

very fierce, and continually at war.

The party descended from the mountain and pursued their way towards the boats. Their Indian friends hung upon their footsteps, showing evidences of admiration and affection, and even carried in their arms any of the French who showed indications of weariness. They b stood about with every sign of grief and regret as the sails were hoisted and the boats bearing the wonderful beings dropped swiftly down the river. On October 4, the boats safely rejoined the Emerillon that lay anchored near the mouth of the Richelieu. On the 11th of the same month, the pinnace was back at her anchorage beside Stadacona, and the whole company was safely reunited. The expedition to Hochelaga had been accomplished in twentytwo days.

CHAPTER VII

THE SECOND VOYAGE-WINTER AT STADACONA

On returning to his anchorage before Ouebec. Cartier found that his companions whom he had left there had not been idle. The ships, it will be remembered, lay moored close to the shore at the mouth of the little river Lairet, a branch of the St Charles. On the bank of the river, during their leader's absence, the men had erected a solid fortification or rampart. Heavy sticks of lumber had been set up on end and joined firmly together, while at intervals cannon, taken from the ships, had been placed in such a way as to command the approach in all directions. The sequel showed that it was well, indeed, for the French that they placed so little reliance on the friendship of the savages.

Donnacona was not long in putting in an appearance. Whatever may have been his real eelings, the crafty old chief feigned a great telight at the safe return of Cartier. At his

solicitation Cartier paid a ceremonial visit to the settlement of Stadacona, on October 13 ten days after his return. The gentlemen of the expedition, together with fifty sailors, al well armed and appointed, accompanied the leader. The meeting between the Indians and their white visitors was similar to those already described. Indian harangues and wild dancing and shouting were the order of the day while Cartier, as usual, distributed knives and trinkets. The French were taken into the Indian lodges and shown the stores of food laid up against the coming winter. Othe objects, too, of a new and peculiar interest were displayed: there were the 'scalp locks' c five men—' the skin of five men's heads,' say Cartier,—which were spread out on a boar. like parchments. The Indians explained tha these had been taken from the heads of five o their deadly enemies, the Toudamani, a fierce people living to the south, with whom the natives of Stadacona were perpetually a war.

A gruesome story was also told of a great massacre of a war party of Donnacona's people who had been on their way down to the Gaspé country. The party, so the story ran, had encamped upon an island near the

Saguenay. They numbered in all two hundred people, women and children being also among the warriors, and were gathered within the shelter of a rude stockade. In the dead of night their enemies broke upon the sleeping Indians in wild assault; they fired the stockade, and those who did not perish in the flames fell beneath the tomahawk. Five only escaped to bring the story to Stadacona. The truth of the story was proved, long after the writing of Cartier's narrative, by the finding of a great pile of human bones in a cave on an island near Bic, not far from the mouth of the Saguenay. The place is called L'Isle au Massacre to-day.

The French now settled down into their winter quarters. They seem for some time to have mingled freely with the Indians of the Stadacona settlement, especially during the month which yet remained before the rigour of winter locked their ships in snow and ice. Cartier, being of an observing and accurate turn of mind, has left in his narrative some interesting notes upon the life and ideas of the savages. They had, he said, no belief in a true God. Their deity, Cudragny, was supposed to tell them the weather, and, if angry, to throw dust into their eyes. They

thought that, when they died, they would go to the stars, and after that, little by little is sink with the stars to earth again, to where the happy hunting grounds lie on the far the horizon of the world. To correct their ignorance, Cartier told them of the true God and of the verities of the Christian faith. In the end the savages begged that he would baptize them and on at least one occasion a great flock of them came to him, hoping to be received into the faith. But Cartier, as he says, having nobody with him 'who could teach them our belief and religion,' and doubting, also, the sincerity of their sudden conversion, put them off with the promise that at his next coming he would bring priests and holy oil and cause them to be baptized.

The Stadacona Indians seem to have lived to on terms of something like community of goods. Their stock of food—including great quantities of pumpkins, peas, and corn—was more or less in common. But, beyond this and their lodges, their earthly possessions were few. They dressed somewhat scantily in skins, and even in the depth of winter were so little protected from the cold as to excite the wonder of their observers. Women whose husbands died never remarried, but went about

7ith their faces smeared thick with mingled rease and soot.

One peculiar custom of the natives especially ttracted the attention of their visitors, and for he oddity of the thing may best be recorded h Cartier's manner. It is an early account of he use of tobacco. 'There groweth also,' he vrote, 'a certain kind of herb, whereof in ummer they make a great provision for all he year, making great account of it, and nly men use it, and first they cause it to be ried in the sun, then wear it about their ecks, wrapped in a little beast's skin made ke a little bag, with a hollow piece of wood r stone like a pipe. Then when they please ney make powder of it, and then put it in one f the ends of the said cornet or pipe, and layig a coal of fire upon it, at the other end suck long that they fill their bodies full of noke till that it cometh out of their mouth nd nostrils, even as out of the funnel of a himney. They say that it doth keep them arm and in health: they never go without me of it about them. We ourselves have ied the same smoke, and, having put it in ar mouths, it seemed almost as hot as pepper.' In spite of the going and coming of the

dians. Cartier from first to last was doubt-

ful of their intentions. Almost every day in the autumn and early winter some of ther appeared with eels and fish, glad to exchang them for little trinkets. But the two interior preters endeavoured to make the Indian believe that the things given them by the French were of no value, and Donnacona di his best to get the Indian children out of the hands of the French. Indeed, the eldest of the children, an Indian girl, escaped from the state of the children, and Indian girl, escaped from the state of the children, and Indian girl, escaped from the state of the children is the children in the state of the children in the state of the children is the children in the children in the children is the children in the children in the children is the children in the ch ships and rejoined her people, and it was only with difficulty that Cartier succeeded in gettin her back again. Meanwhile a visiting chief from the country farther inland, gave the French captain to understand that Donnacon and his braves were waiting only an opport tunity to overwhelm the ships' company Cartier kept on his guard. He strengthene the fort with a great moat that ran all roun the stockade. The only entry was now by lifting bridge; and pointed stakes were drive in beside the upright palisade. Fifty mer divided into watches, were kept on guard a night, and, at every change of the watch, the Indians, across the river in their lodges of the Stadacona settlement, could hear the lousounds of the trumpets break the clear silence of the winter night.

We have no record of the life of Cartier and his followers during the winter of their solation among the snows and the savages of Duebec. It must, indeed, have been a season of dread. The northern cold was soon upon hem in all its rigour. The ships were frozen n at their moorings from the middle of lovember till April 15. The ice lay two athoms thick in the river, and the driving nows and great drifts blotted out under the rozen mantle of winter all sight of land and vater. The French could scarcely stir from heir quarters. Their fear of Indian treachery and their ignorance of the trackless country bout them held them imprisoned in their hips. A worse peril was soon added. The courge of scurvy was laid upon them-an wful disease, hideous in its form and deadly in its effect. Originating in the Indian camp, spread to the ships. In December fifty of the tadacona Indians died, and by the middle of ebruary, of the hundred and ten men that hade up Cartier's expedition, only three or bur remained in health. Eight were already head, and their bodies, for want of burial, lay vozen stark beneath the snowdrifts of the ver, hidden from the prying eyes of the livages. Fifty more lay at the point of death,

and the others, crippled and staggering with the onslaught of disease, moved to and from at their tasks, their fingers numbed with cold, their hearts frozen with despair.

The plague that had fallen upon them was such as none of them had ever before seen. The legs of the sufferers swelled to huge, unsightly, and livid masses of flesh. Their sinews shrivelled to blackened strings, pimpled with purple clots of blood. The awful disease worked its way upwards. The arms hung hideous and useless at the side, the mouth rotted till the teeth fell from the putrid flesh. Chilled with the cold, huddled in the narrow holds of the little ships fast frozen in the endless desolation of the snow, the agonized sufferers breathed their last, remote from aid, far from the love of women, and deprived of the consolations of the Church. Let those who realize the full horror of the picture think well upon what stout deeds the commonwealth of Canada has been founded.

Without the courage and resource of their leader, whose iron constitution kept him in full health, all would have been lost. Carties spared no efforts. The knowledge of his situation was concealed from the Indians None were allowed aboard the ships, and, as

far as might be, a great clatter of hammering was kept up whenever the Indians appeared n sight, so that they might suppose that Cartier's men were forced by the urgency of heir tasks to remain on the ships. Nor was piritual aid neglected. An image of the Virgin Mary was placed against a tree about bow-shot from the fort, and to this all who ould walk betook themselves in procession n the Sunday when the sickness was at its reight. They moved in solemn order, singing s they went the penitential psalms and the itany, and imploring the intercession of the lirgin. Thus passed the days until twentyive of the French had been laid beneath the now. For the others there seemed only the rospect of death from disease or of destruction t the hands of the savages.

It happened one day that Cartier was walkng up and down by himself upon the ice when
e saw a band of Indians coming over to him
rom Stadacona. Among them was the inerpreter Domagaya, whom Cartier had known
be stricken by the illness only ten days before,
ut who now appeared in abundant health.
In being asked the manner of his cure, the
atterpreter told Cartier that he had been healed
y a beverage made from the leaves and bark

0

t

S

of a tree. Cartier, as we have seen, had kept from the Indians the knowledge of his troubles. for he dared not disclose the real weakness of the French. Now, feigning that only a servant was ill, he asked for details of the remedy, and when he did so, the Indians sent their women to fetch branches of the tree in question. The bark and leaves were to be boiled, and the drink thus made was to be taken twice a day. The potion was duly administered, and the cure that it effected was so rapid and so complete that the pious Cartier declared it a real and evident miracle. 'If all the doctors of Lorraine and Montpellier had been there with all the drugs of Alexandria,' he wrote, 'they could not have done as much in a year as the said tree did in six days.' An entire treeprobably a white spruce—was used up in less than eight days. The scourge passed and the sailors, now restored to health, eagerly awaited the coming of the spring.

Meanwhile the cold lessened; the ice about the ships relaxed its hold, and by the middle of April they once more floated free. But a new anxiety had been added. About the time when the fortunes of Cartier's company were at their lowest. Donnacona had left his camp with certain of his followers, ostensibly

to spend a fortnight in hunting deer in the forest. For two months he did not return. When he came back, he was accompanied not only by Taignoagny and his own braves, but by a great number of savages, fierce and strong. whom the French had never before seen. Cartier was assured that treachery was brewling, and he determined to forestall it. He I took care that his men should keep away from the settlement of Stadacona, but he sent over his servant, Charles Guyot, who had endeared himself to the Indians during the winter. Guyot reported that the lodges were filled with strange faces, that Donnacona had pretended to be sick and would not show himself, and that he himself had been received with suspicion, Taignoagny having forbidden him to enter into some of the houses.


Cartier's plan was soon made. The river was now open and all was ready for departure. Rather than allow himself and his men to be overwhelmed by an attack of the great concourse of warriors who surrounded the settlement of Stadacona, he determined to take his leave in his own way and at his own time, and to carry off with him the leaders of the savages themselves. Following the custom of his age, he did not wish to return without the visible

signs of his achievements. Donnacona had freely boasted to him of the wonders of the great country far up beyond Hochelaga, of lands where gold and silver existed in abundance, where the people dressed like the French in woollen clothes, and of even greater wonders still,—of men with no stomachs, and of a race of beings with only one leg. These things were of such import, Cartier thought, that they merited narration to the king of France himself. If Donnacona had actually seen them, it was fitting that he should describe them in the august presence of Francis I.

The result was a plot which succeeded. The two ships, the Grande Hermine and the Emerillon, lay at anchor ready to sail. Owing to the diminished numbers of his company, Cartier had decided to abandon the third ship. He announced a final ceremony to signalize the approaching departure. On May 3, 1536, a tall cross, thirty-five feet high was planted on the river bank. Beneath the cross-bar it carried the arms of France, and on the upper part a scroll in ancient lettering that read, 'Franciscus Primus Dei Gratia Francorum Rex Regnat,' which means, freely translated, 'Francis I, by the grace of God King of the French, is sovereign.'



THE FINAL CEREMONY AT QUEBEC, MAY 3, 1536
From an old engraving



Donnacona, Taignoagny, Domagaya and a few others, who had been invited to come on board the ships, found themselves the prisoners of the French. At first rage and consternation seized upon the savages, deprived by this stratagem of their chief. They gathered in great numbers on the bank, and their terrifying howls and war-cries resounded throughout the night. But Donnacona, whether from simplicity or craft, let himself be pacified with new presents and with the promise of a speedy return in the year following. He showed himself on the deck of the captain's ship, and his delighted followers gathered about in their canoes and swore renewed friendship with the white men, whom they had, in all likelihood, plotted to betray. Gifts were exchanged, and the French bestowed a last shower of presents on the assembled Indians. Finally, on May 6, the caravels dropped down the river, and the homeward voyage began.

The voyage passed without incident. The ships were some time in descending the St Lawrence. At Isle-aux-Coudres they waited for the swollen tide of the river to abate. The Indians still flocked about them in canoes, talking with Donnacona and his men, but powerless to effect a rescue of the chief. Con-

trary winds held the vessels until, at last, on May 21, fair winds set in from the west that carried them in an easy run to the familiar coast of Gaspé, past Brion Island, through the passage between Newfoundland and the Cape Breton shore, and so outward into the open Atlantic.

'On July 6, 1536,' so ends Cartier's chronicle of this voyage, 'we reached the harbour of St Malo, by the Grace of our Creator, whom we pray, making an end of our navigation, to grant us His Grace, and Paradise at the end. Amen.'

N

CHAPTER VIII

THE THIRD VOYAGE

NEARLY five years elapsed after Cartier's return to St Malo before he again set sail for the New World. His royal master, indeed, had received him most graciously. Francis had deigned to listen with pleasure to the recital of his pilot's adventures, and had ordered him to set them down in writing. Moreover, he had seen and conversed with Donnacona and the other captive Indians, who had told of the wonders of their distant country. The Indians had learned the language of their captors and spoke with the king in French. Francis gave orders that they should be received into the faith, and the registers of St Malo show that on March 25, 1538, or 1539 (the year is a little uncertain), there were baptized three savages from Canada brought from the said country by 'honnete homme [honest man], Jacques Cartier, captain of our Lord the King.'

But the moment was unsuited for further

wa

en

Th

and

DI

ra

iss

an

ly

m

Ti

ge

in

01

cl

sl

endeavour in the New World. Francis had enough to do to save his own soil from the invading Spaniard. Nor was it until the king of France on June 15, 1538, made a truce with his inveterate foe, Charles V, that he was able to turn again to American discovery. Profoundly impressed with the vast extent and unbounded resources of the countries described in Cartier's narrative, the king decided to assume the sovereignty of this new land, and to send out for further discovery an expedition of some magnitude. At the head of it he placed Jean François de la Roque, Sieur de Roberval, whom, on January 15, 1540, he created Lord of Norumbega, viceroy and lieutenant-general of Canada, Hochelaga, Saguenay, Newfoundland, Belle Isle, Carpunt, Labrador, the Great Bay, and Baccalaos. name Norumbega is an Indian word, and was used by early explorers as a general term for the territory that is now Maine, New Brunswick, and Nova Scotia. Baccalaos is the name often given by the French to Newfoundland, the word itself being of Basque origin and meaning 'codfish,' while Carpunt will be remembered as a harbour beside Belle Isle, where Cartier had been stormbound on his first voyage.

The king made every effort to further Roberval's expedition. The Lord of Norumbega was given 45,000 livres and full authority to enlist sailors and colonists for his expedition. The latter appears to have been a difficult task. and, after the custom of the day, recourse was presently had to the prisons to recruit the ranks of the prospective settlers. Letters were issued to Roberval authorizing him to search the jails of Paris, Toulouse, Bordeaux, Rouen, and Dijon and to draw from them any convicts lying under sentence of death. Exception was made of heretics, traitors, and counterfeiters. as unfitted for the pious purpose of the voyage. The gangs of these miscreants, chained together and under guard, came presently trooping into St Malo. Among them, it is recorded. walked a young girl of eighteen, unconvicted of any crime, who of her own will had herself chained to a malefactor, as hideous physically as morally, whose lot she was determined to share.

To Roberval, as commander of the enterprise, was attached Cartier in the capacity of captain-general and master-pilot. The letters patent which contain the appointment speak of him as our 'dear and well-beloved Jacques Cartier, who has discovered the large countries of Canada and Hochelaga which lie at the end of Asia.' Cartier received from Roberval about 31,300 livres. The king gave to him for this vovage the little ship Emerillon and commanded him to obtain four others and to arm and equip the five. The preparations for the voyage seem to have lasted throughout the winter and spring of the years 1540-41. The king had urged Cartier to start by the middle of April, but it was not until May 23, 1541, that the ships were actually able to set Even then Roberval was not ready to leave. Cannon, powder, and a varied equipment that had been purchased for the voyage were still lying at various points in Normandy and Champagne. Cartier, anxious to follow the king's wishes, could wait no longer and, at length, he set out with his five ships, leaving Roberval to prepare other ships at Honfleur and follow as he might. From first to last the relations of Cartier and Roberval appear to need further explanation than that which we Roberval was evidently the nominal head of the enterprise and the feudal lord of the countries to be claimed, but Cartier seems to have been restless under any attempt to dictate the actual plan to be adopted, and his final desertion of Roberval may be ascribed to the

hat

o g

osition in which he was placed by the divided ommand of the expedition.

The expedition left St Malo on May 23, 541, bearing in the ships food and victuals or two years. The voyage was unprosperous. ontrary winds and great gales raged over the itlantic. The ships were separated at sea, and before they reached the shores of Newoundland were so hard put to it for fresh water hat it was necessary to broach the cider casks o give drink to the goats and the cattle which hey carried. But the ships came together resently in safety in the harbour of Carpunt eside Belle Isle, refitted there, and waited ainly for Roberval. They finally reached the arbour of the Holy Cross at Stadacona on lugust 23.

The savages flocked to meet the ships with great display of joy, looking eagerly for the eturn of their vanished Donnacona. Their lew chief, Agouhanna, with six canoes filled with men, women, and children, put off from he shore. The moment was a difficult one. Donnacona and all his fellow-captives, except nly one little girl, had died in France. Cartier ared not tell the whole truth to the natives, and he contented himself with saying that Donnacona was dead, but that the other

Indians had become great lords in France, had married there and did not wish to return. Whatever may have been the feeling of the tribe at this tale, the new chief at least was well pleased. 'I think,' wrote Cartier, in his narrative of this voyage, 'he took it so well because he remained lord and governor of the country by the death of the said Donnacona.' Agouhanna certainly made a great show of friendliness. He took from his own head the ornament of hide and wampum that he wore and bound it round the brows of the French fleader. At the same time he put his arms about his neck with every sign of affection.

When the customary ceremonies of eating and drinking, speech-making, and presentations had ended, Cartier, after first exploring with his boats, sailed with his ships a few miles above Stadacona to a little river where good anchorage was found, now known as the Cap Rouge river. It enters the St Lawrence a little above Quebec. Here preparations were at once made for the winter's sojourn. Cannon were brought ashore from three of the ships. A strong fort was constructed, and the little settlement received the pretentious name Charlesbourg Royal. The remaining part of the month of August 1541 was spent in

naking fortifications and in unloading the ships. On September 2 two of the ships, commanded by Mace Jalobert, Cartier's brother-in-law and companion of the preceding voyage, and Etienne Nouel, his nephew, were sent back to France to tell the king of what had been done, and to let him know that Roberval and not yet arrived.

As on his preceding voyages, Cartier was reatly impressed by the aspect of the country bout him. All round were splendid forests of oak and maple and cedar and beech, which urpassed even the beautiful woodlands of France. Grape vines loaded with ripe fruit nung like garlands from the trees. Nor was he forest thick and tangled, but rather like in open park, so that among the trees were creat stretches of ground wanting only to be illed. Twenty of Cartier's men were set to urn the soil, and in one day had prepared and own about an acre and a half of ground. The cabbage, lettuce, and turnip seed that hey planted showed green shoots within a veek.

At the mouth of the Cap Rouge river there s a high point, now called Redclyffe. On his Cartier constructed a second fort, which commanded the fortification and the ships

100

below. A little spring supplied fresh water, and the natural situation afforded a protection against attack by water or by land. While the French laboured in building the stockades s and in hauling provisions and equipments from the ships to the forts, they made other discoveries that impressed them more than the forest wealth of this new land. Close beside the upper fort they found in the soil a good store of stones which they 'esteemed to be diamonds.' At the foot of the slope along the St Lawrence lay iron deposits, and the sand of the shore needed only, Cartier said, to be put into the furnace to get the iron from it. At the water's edge they found 'certain leaves a of fine gold as thick as a man's nail,' and in the slabs of black slate-stone which ribbed the open glades of the wood there were veins of mineral matter which shone like gold and silver. Cartier's mineral discoveries have unfortunately not resulted in anything. We know now that his diamonds, still to be seen about Cap Rouge, are rock crystals. The gold which he later on showed to Roberval, and which was tested, proved genuine enough, but the quantity of such deposits in the region has proved insignificant. It is very likely that Cartier would make the most of his mineral discoveries as the readiest means of exciting his master's interest.

When everything was in order at the settlement, the provisions landed, and the building well under way, the leader decided to make a brief journey to Hochelaga, in order to view more narrowly the rapids that he had seen, and to be the better able to plan an expedition into the interior for the coming spring. The account of this journey is the last of Cartier's exploits of which we have any detailed account, and even here the closing pages of his narrative are unsatisfactory and inconclusive. What is most strange is that, although he expressly says that he intended to 'go as far as Hochelaga, of purpose to view and understand the fashion of the saults [falls] of water,' he makes no mention of the settlement of Hochelaga itself, and does not seem to have visited it.

The Hochelaga expedition, in which two boats were used, left the camp at Cap Rouge on September 7, 1541. A number of Cartier's gentlemen accompanied him on the journey, while the Viscount Beaupré was left behind in command of the fort. On their way up the river Cartier visited the chief who had entrusted his little daughter to the care of

the

for

pas

frie

tha

the

des

mo

rea

ver

imr

whi

seen

Wat

Fra

But

and

hos

The

tras

ing

und

the

as t

that

the French at Stadacona at the time of Cartier's wintering there. He left two young French boys in charge of this Indian chief that they might learn the language of the country. No further episode of the journey is chronicled until on September II the boats arrived at the foot of the rapids now called Lachine. Cartier tells us that two leagues from the foot of the bottom fall was an Indian village called Tutonaguy, but he does not say whether or not this was the same place as the Hochelaga of his previous voyage. The French left their boats and, conducted by the Indians, walked along the portage path that led past the rapids. There were large encampments of natives beside the second fall, and they received the French with every expression of good-will. By placing little sticks upon the ground they gave Cartier to understand that a third rapid was to be passed, and that the river was not navigable to the country of Saguenay.

Convinced that further exploration was not possible for the time being, the French returned to their boats. As usual, a great concourse of Indians had come to the spot. Cartier says that he 'understood afterwards' that the Indians would have made an end of the French, but judged them too strong for

the attempt. The expedition started at once for the winter quarters at Cap Rouge. As they passed Hochelay—the abode of the supposed friendly chief near Portneuf—they learned that he had gone down the river ahead of them to devise means with Agouhanna for the destruction of the expedition.

Cartier's narrative ends at this most dramatic moment of his adventures. He seems to have reached the encampment at Cap Rouge at the very moment when an Indian assault was mminent. We know, indeed, that the attack, which, from certain allusions in the narrative, seems presently to have been made, was warded off, and that Cartier's ships and a part at least of his company sailed home to France, falling in with Roberval on the way. But the story of the long months of anxiety ind privation, and probably of disease and ostilities with the Indians, is not recorded. The narrative of the great explorer, as it is ranslated by Hakluyt, closes with the followng ominous sentences:

'And when we were arrived at our fort, we inderstood by our people that the savages of he country came not any more about our fort, is they were accustomed, to bring us fish, and hat they were in a wonderful doubt and fear

104 THE MARINER OF ST MALO

of us. Wherefore our captain, having been advised by some of our men which had been at Stadacona to visit them that there was a wonderful number of the country people assembled together, caused all things in our fortress to be set in good order.' And beyond these words, Cartier's story was never written, or, if written, it has been lost.

CHAPTER IX

THE CLOSE OF CARTIER'S CAREER

GREAT doubt and uncertainty surround the ultimate fate of Roberval's attempted colony, of which Cartier's expedition was to form the advance guard. Roberval, as already seen. had stayed behind in France when Cartier sailed in 1541, because his equipment was not yet ready for the voyage. Nor does he seem to have finally started on his expedition for nearly a year after the departure of Cartier. It has been suggested that Roberval did set sail at some time in the summer of 1541, and that he reached Cape Breton island and built a fort there. So, at least, a tradition ran that was repeated many years later by Lescarbot in his Histoire de la Nouvelle France. this statement is true, it must mean that Roberval sailed home again at the close of 1541, without having succeeded in finding Cartier, and that he prepared for a renewed expedition in the spring of the coming year.

But the evidence for any such voyage is not conclusive.

What we know is that on April 16, 1542, Roberval sailed out of the port of Rochelle with three tall ships and a company of two hundred persons, men and women, and that with him were divers gentlemen of quality. On June 8, 1542, his ships entered the harbour of St John's in Newfoundland. They found there seventeen fishing vessels, clear proof that by this time the cod fisheries of the Newfoundland Banks were well known. They were, indeed, visited by the French, the Portuguese, and other nations. Here Roberval paused to refit his ships and to replenish his stores. While he was still in the harbour. one day, to his amazement, Cartier sailed in with the five ships that he was bringing away from his abandoned settlement at Charlesbourg Royal. Cartier showed to his superior the 'diamonds' and the gold that he was bringing home from Canada. He gave to Roberval a glowing account of the country that he had seen, but, according to the meagre details that appear in the fragment in Hakluyt's Voyages, he made clear that he had been compelled to abandon his attempt at settlement. 'He could not with his small company

withstand the savages, which went about daily to annoy him, which was the cause of his return into France.'

Except what is contained in the few sentences of this record we know nothing of what took place between Roberval and Cartier. But it was quite clear that the latter considered the whole enterprise as doomed to failure. It is more than likely that Cartier was dissatisfied with Roberval's delay, and did not care to continue under the orders of a leader inferior to himself in capacity. Be this as it may, their final parting stands recorded in the following terms, and no historical document has as yet come to light which can make the exact situation known to us. 'When our general [Roberval], being furnished with sufficient forces, commanded him [Cartier] to go back with him, he and his company, moved as it seems with ambition, because they would have all the glory of the discovery of those parts themselves, stole privily away the next night from us, and, without taking their leaves, departed home for Brittany.' The story, it must be remembered, comes from the pen of either Roberval or one of his associates.

The subsequent history of Roberval's colony, as far as it is known, can be briefly told. His


ships reached the site of Charlesbourg Royal late in July 1542. He landed stores and munitions and erected houses, apparently on a scale of some magnitude, with towers and fortifications and with great kitchens, halls, and living rooms. Two ships were sent home in the autumn with news of the expedition, their leader being especially charged to find out whether the rock crystals carried back by Cartier had turned out to be diamonds. All the other colonists remained and spent the winter in this place. In spite of their long preparation and of their commodious buildings, they seem to have endured sufferings as great as, or even greater than, those of Cartier's men at Stadacona seven years before. Supplies of food ran short, and even in the autumn before the stern winter had begun it was necessary to put the whole company on carefully measured rations. Disease broke out among the French, as it had broken out under Cartier, and about fifty of their number perished before the coming of the spring. Their lot was rendered more dreadful still by quarrelling and crime. Roberval could keep his colonists in subjection only by the use of irons and by the application of the lash. The gibbet, reared beside the fort, claimed its toll of their number.

The winter of their misery drew slowly to its close. The ice of the river began to break in April. On June 5, 1543, their leader, Roberval, embarked on an expedition to explore the Saguenay, 'leaving thirty persons behind in the fort, with orders that if Roberval had not returned by the first of July, they were to depart for France.' Whither he went and what he found we do not know. We read that on June 14 certain of his company came back with messages to the fort: that five days later still others came back with instructions that the company at the fort were to delay their departure for France until July 19. And here the narrative of the colony breaks off.

Of Roberval's subsequent fate we can learn hardly anything. There is some evidence to show that Cartier was dispatched from France to Canada to bring him back. Certain it is that in April 1544 orders were issued for the summons of both Cartier and Roberval to appear before a commission for the settling of their accounts. The report of the royal auditors credits Cartier apparently with a service of eight months spent in returning to Canada to bring Roberval home. On the strength of this, it is thought likely that Cartier, returning safely to France in the IIO

summer of 1542, was sent back again at the king's command to aid in the return of the colonists, whose enterprise was recognized as a failure. After this, Roberval is lost to sight in the history of France. Certain chroniclers have said that he made another voyage to the New World and perished at sea. Others have it that he was assassinated in Paris near the church of the Holy Innocents. But nothing is known.

Cartier also is practically lost from sight during the last fifteen years of his life. His name appears at intervals in the local records. notably on the register of baptisms as a godfather. As far as can be judged, he spent the remainder of his days in comfortable retirement in his native town of St Malo. Besides his house in the seaport he had a country residence some miles distant at Limoilou. This old house of solid and substantial stone, with a courtyard and stone walls surrounding it, is still standing. There can be no doubt that the famous pilot enjoyed during his closing years a universal esteem. It is just possible that in recognition of his services he was elevated in rank by the king of France, for in certain records of St Malo in 1549, he is spoken of as the Sieur de Limoilou. But this



CARTIER'S MANOR HOUSE AT LIMOILOU, NEAR ST MALO From Baxter's Memoir of Jacques Cartier



may have been merely the sort of courtesy title often given in those days to the proprietors of small landed estates.

It was sometimes the custom of the officials of the port of St Malo to mark down in the records of the day the death of any townsman of especial note. Such an entry as this is the last record of the great pilot. In the margins of certain documents of September 1, 1557, there is written in the quaint, almost unreadable penmanship of the time: 'This said Wednesday about five in the morning died Jacques Cartier.'

There is no need to enlarge upon the greatness of Cartier's achievements. It was only the beginning of a far-reaching work, the completion of which fell to other hands. But it is Cartier's proud place in history to bear the title of discoverer of a country whose annals were later to be illumined by the exploits of a Champlain and a La Salle, and the martyrdom of a Brébeuf; which was to witness, for more than half a century, a conflict in arms between Great Britain and France, and from that conflict to draw the finest pages of its history and the noblest inspiration of its future; a country upon whose soil, majestic in its expanse of river, lake, and forest, was to be reared a

commonwealth built upon the union and harmony of the two great races who had fought for its dominion.

Jacques Cartier, as much perhaps as any man of his time, embodied in himself what was highest in the spirit of his age. He shows us the daring of the adventurer with nothing of the dark cruelty by which such daring was often disfigured. He brought to his task the simple faith of the Christian whose devout fear of God renders him fearless of the perils of sea and storm. The darkest hour of his adversity in that grim winter at Stadacona found him still undismaved. He came to these coasts to find a pathway to the empire of the East. He found instead a country vast and beautiful beyond his dreams. thusiasm of it entered into his soul. Asia was forgotten before the reality of Canada. Since Cartier's day four centuries of history have hallowed the soil of Canada with memories and associations never to be forgotten. patriotism can find no finer example than the instinctive admiration and love called forth in the heart of Jacques Cartier by the majestic beauty of the land of which he was the discoverer.

ITINERARY OF CARTIER'S VOYAGES

Adapted from Baxter's 'Memoir of Jacques Cartier'

VOYAGE OF 1534

æ				
	pri	120	Monday	Cartier leaves St Malo.
1	Tay	IO	Sunday	Arrives at Bonavista.
	,,	21	Thursday	Reaches Isle of Birds.
l	,,	24	Sunday	Entersthe harbour of Kirpon.
	une	9	Tuesday	Leaves Kirpon.
١	22	10	Wednesday	Enters the harbour of Brest.
l	22	II	Thursday	St Barnabas Day. Hears
١				Mass and explores coast in boats.
	•	12	Friday	Names St Anthoine, Servan; plants cross and names river St Jacques, and har- bour Jacques Cartier.
	27	13	Saturday	Returns to ships.
l	,,	14	Sunday	Hears Mass.
	"	15	Monday	Sails toward north coast of Newfoundland.
	99	16	Tuesday	Follows the west coast of Newfoundland and names the Monts des Granches.
I		M.st.	M	
ı	10.		PMD	H

114 THE MARINER OF ST MALO

June	17	Wednesday	Names the Colombiers, Bay St Julien, and Capes Royal and Milk.
"	18	Thursday	Stormy weather to 24th; explores coast between Capes Royal and Milk.
,,	24	Wednesday	Festival of St John the Baptist. Names Cape St John.
"	Ŭ	Thursday and	Weather bad; sails to- ward the west and south-
"	26	Friday J	west; discovers Isles Margaux, Brion, and Cape Dauphin.
,,	27	Saturday	Coasts toward west-south- west.
,,	28	Sunday	Reaches Cape Rouge.
"		Monday	Festival of St Peter. Names Alezay and Cape St Peter, and continues course west- south-west.
"	30	Tuesday	Towards evening descries land appearing like two islands.
July	I	Wednesday	Names Capes Orleans and Savages.
,,	2	Thursday	Names Bay St Leonarius.
"	3	Friday	Continues northerly course and names Cape Hope.
"	4	Saturday	Arrives at Port Daniel; remains there until 12th.

ITINERARY OF CARTIER'S VOYAGES 115

July 16 Thursday Enters Gaspé Bay, and remains until 25th on account of storm.

, 22 Wednesday Lands and meets savages.

" 24 Friday Plants a cross.

", 25 Saturday Sets sail with good wind toward Anticosti.

" 27 Monday Approaches coast.

" 28 Tuesday Names Cape St Louis.

,, 29 Wednesday Names Cape Montmorency and doubles East Cape of Anticosti.

Aug. I Saturday Sights northern shore of the Gulf of St Lawrence.

,, 8 Saturday Approaches west coast of Newfoundland.

,, 9 Sunday Arrives at Blanc Sablon, and makes preparations to return home.

", 15 Saturday Festival of the Assumption.

Hears Mass and sets sail for France.

Sept. 5 Saturday Arrives at St Malo.

SECOND VOYAGE, 1535

May 16 Sunday First Pentecost. The crew commune at Cathedral and receive Episcopal Benediction.

" 19 Wednesday Departure from St Malo.

,, 26 Wednesday Contrary winds.

116 THE MARINER OF ST MALO

25	Friday	Ships separated by storm.
7	Wednesday	Cartier reaches the Isle of Birds.
8	Thursday	Enters Strait of Belle Isle.
15	Thursday	Reaches the rendezvous at Blanc Sabion.
26	Monday	Ships meet.
29	Thursday	Follows north coast and names Isles St William.
30	Friday	Names Isles St Marthy.
31	Saturday	Names Cape St Germain.
I	Sunday	Contrary winds; enters St Nicholas Harbour.
8	Sunday	Sails toward the southern coast.
9	Monday	Contrary wind; turns toward north and stops in Bay St Lawrence.
13	Friday	Leaves Bay St Lawrence, approaches Anticosti, and doubles the western point.
15	Sunday	Festival of the Assumption. Names Anticosti, Isle of the Assumption.
16	Monday	Continues along coast.
		Turns toward the north.
		Amirros et the Comon Televide
	Thursday Friday	Arrives at the Seven Islands.
	7 8 15 26 29 30 31 1 8 9 13 15	8 Thursday 15 Thursday 26 Monday 29 Thursday 30 Friday 31 Saturday 1 Sunday 8 Sunday 9 Monday 13 Friday 15 Sunday 16 Monday 17 Tuesday

" 21 Saturday Sails west, but obliged to

return to the Seven Islands owing to head winds.

ITINERARY OF CARTIER'S VOYAGES 117

				•
	Aug.	24	Tuesday	Leaves the Seven Islands and sets sail toward south.
	,,	29	Sunday	Martyrdom of St John
				Baptist. Reaches harbour of Isles St John.
	Sept.	I	Wednesday	Quits the harbour and directs his course toward the Saguenay.
		_	T1	
	"	2	Thursday	Leaves the Saguenay and reaches the Bic Islands.
	,,	6	Monday	Arrives at Isle-aux-Coudres.
	"	7	Tuesday	Reaches Island of Orleans.
	"	ò	Thursday	Donnacona visits Cartier.
	"		Monday	Sails toward the River St
	"			Charles.
	**	14	Tuesday	Exaltation of the Holy Cross. Reaches entrance of St Charles River.
	"	15	Wednesday	Plants buoys to guide his ships.
	"	16	Thursday	Two ships are laid up for the winter.
1	"	17	Friday	Donnacona tries to dissuade Cartier from going to
1			গ	Hochelaga.
		тΩ	Saturday	Donnacona's stratagem to
-	"	10	Satur day	deter Cartier from going to Stadacona.
The second second	"	19	Sunday	Cartier starts for Hochelaga with his pinnace and two boats.

118 THE MARINER OF ST MALO

Sept.	. 28	Tuesday	Enters Lake St Peter.
"	29	Wednesday	Leaves his pinnace, and pro-
			ceeds with his boats.
Oct.		Saturday	Arrives at Hochelaga.
"	3	Sunday	Lands and visits town and
			mountain, which he named
			Mount Royal, and leaves
			Sunday.
"		Monday	Regains his pinnace.
"	5	Tuesday	Takes his way back to
			Stadacona.
"	7	Thursday	Stops at Three Rivers, and
			plants cross upon an island.
>>	II	Monday	Arrives at the anchorage
		-	beside Stadacona.
"		Tuesday	Donnacona visits Cartier.
>>	13	Wednesday	
			visit Stadacona.
			1536
April	16	Sunday	Easter Sunday. The river
•		-	clear of ice.
,,	22	Saturday	Donnacona visits Cartier
		-	with large number of

Stadacona.

May 3 Wednesday Festival of the Holy Cross.

A cross planted; Cartier seizes Donnacona.

" 28 Friday

savages.

Cartier sends Guyot to

ITINERARY OF CARTIER'S VOYAGES 119

May 5 Friday The people of Stadacona bring provisions for Cartier's captives. Cartier sails. 6 Saturday •• 7 Sunday Arrives at Isle-aux-Coudres. •• 15 Monday Exchanges presents with the •• savages. 22 Monday Reaches Isle Brion. 25 Thursday Festival of the Ascension. •• a low, sandy Reaches island. " 26 Friday Returns to Isle Brion. June I Thursday Names Capes Lorraine and St Paul. 4 Sunday Fourth of Pentecost, Names harbour of St Esprit. Departs from the harbour of 6 Tuesday St Esprit. II Sunday St Barnabas Dav. At Isles •• St Pierre. 16 Friday Departs from Isles St Pierre and makes harbour at Rougenouse. 19 Monday Leaves Rougenouse and sails for home.

THIRD VOYAGE, 1541

Reaches St Malo.

July 6 Friday

May 23 Monday Cartier leaves St Malo with five ships.

THE MARINER OF ST MALO T20

Aug. 23 Tuesday
,, 25 Thursday
Sept. 2 Friday
Arrives before Stadacona.
Lands artillery.
Sends two of his ships hor

Sends two of his ships home.

7 Wednesday Sets out for Hochelaga. 22 II Sunday Arrives at Lachine Rapids.

(The rest of the voyage is unknown.)

BIBLIOGRAPHICAL NOTE

A GREAT many accounts of the voyages of Jacques Cartier have been written both in French and in English: but the fountain source of information for all of these is found in the narratives written by Cartier himself. The story of the first voyage was written under the name of Relation Originale du Voyage de Jacques Cartier au Canada en 1534. The original manuscript was lost from sight for over three hundred years, but about half a century ago it was discovered in the Imperial Library (now the National Library) at Paris. Its contents, however, had long been familiar to English readers through the translation which appears in Hakluvt's Voyages, published in 1600. same collection is also found the narrative of the second voyage, as translated from the Bref Recit written by Cartier and published in 1545, and the fragment of the account of the third voyage of which the rest is lost. For an exhaustive bibliography of Cartier's voyages see Baxter, A Memoir of Jacques Cartier (New York, 1006). An exceedingly interesting little book is Sir Joseph Pope's Jacques Cartier: His Life and 191

122 THE MARINER OF ST MALO

Voyages (Ottawa, 1890). The student is also recommended to read The Saint Lawrence Basin and its Borderlands, by Samuel Edward Dawson; papers by the Abbé Verreau, John Reade, Bishop Howley and W. F. Ganong in the Transactions of the Royal Society of Canada; the chapter, 'Jacques Cartier and his Successors,' by B. F. de Costa, in Winsor's Narrative and Critical History of America, and the chapter 'The Beginnings of Canada,' by Arthur G. Doughty, in the first volume of Canada and its Provinces (Toronto, 1913).

INDEX

Agouhanna, Indian chief at Stadacona, 97, 98. Anguille, Cape, called by Cartier Cape St John, 23. Anticosti, 36, 37, 38, 45, 47.

Baccalaos, name given by the French to Newfoundland,

94.
Beaupré, Viscount, commander of fort at Cap Rouge, 101.
Belle Isle, Strait of, 16, 17, 45.
Bic Islands, 50.
Blanc Sablon, 17, 39.
Bonavista, Cape, 12, 13.
Brest, harbour, 17; fort and settlement at. 17.

Cap-des-Rosiers, medallion of Cartier ound at, 3-4. Cap-des-Sauvages, 28. Cap Rouge river, Cartier's

third expedition winters at, 98, 99; Cartier attacked by

Indians at, 103.

Cartier, Jacques, portraits of, I-4; birth, family history, marriage, 6, 7; little knowledge of before becoming a master-pilot, 8-11; sets out on first voyage of exploration, 12; first opinions of New Land, 19, 20; discovers

Brion Island, 25-7; first trading with natives, 31; plants a cross with the fleurs-de-lis of France at Gaspé, 34-6; takes two young Indians to France, 36; ships and company of second voyage, 42; reaches Newfoundland, 44; navigates and charts Strait of Belle Isle 45; ascends the St Lawrence, 49, 50, 67; reaches Hochelaga, 69; scribes Hochelaga and its people, 71-6; returns to Stadacona, 78: efforts to convert Indians, 82; describes Indians' use of tobacco, 83; strengthens his stockade, 84; carries off Donnacona and two interpreters to France, 91; made captain-general and masterpilot under Roberval, 95; sails without Roberval. 06: again visits Hochelaga, 101; meets Roberval at St John's, 106; returns to France, 107; sent out again to find Roberval, 109; dies at St Malo, III; his courage and devotion, II2.

Castle Bay, 17. Chaleur Bay, named by Cartier,

33-

124 THE MARINER OF ST MALO

Charlevoix, theory as to name Saguenay, 46.

Cudragny, an Indian deity, 64. Cumberland Harbour, first named Jacques Cartier Harbour, 19.

Domagaya, one of the Indians Cartier took to France, 54,66; tells Cartier cure for scurvy, 87-8; taken to France again, 91; baptized at St Malo, 93; dies in France, 97.

Donnacona, Indian chief, called by Cartier Lord of Canada, 55, 59, 60, 65, 79; brings strange Indians to Stadacona, 89; taken to France by Cartier, [91; baptized at St Malo, 93; dies in France, 97.

East Cape, named Cape St Louis by Cartier, 37.

Francis I, 11; Cartier takes possession of land in his name at Gaspé, 34; and at Stadacona, 90; meets Donnacona and other Indians, 93; decidesto assume sovereignty of New Land, 94; sends out Roberval expedition, 94, 95. Funk Island, Cartier's Island of Birds, 15.

Gaspé Bay, wooden cross planted by Cartier at, 34-5. Guyot, Charles, servant to Cartier, 89.

Hakluyt, translator of Cartier's narrative, 71, 103, 106.

Hochelaga, largest Indian settlement, 54; reached by Cartier, 69; Cartier again journeys to, 101.

Huron-Iroquois settlement at Quebec, 53.

Isle-aux-Coudres, named by Cartier, 51.

Jalobert, Mace, brother-in-law of Cartier, with him in second and third voyages, 43, 99.

Limoilou, Cartier's country place near St Malo, 110. L'Isle au Massacre, 81.

Magdalen Islands, 25. Miramichi Bay, 30. Miscou, Point, first called Cape of Good Hope, 30. Mount Royal, 69, 73, 76.

Newfoundland, fishing on the Banks, 8, 106; Cartier reaches, 12, 22; Roberval reaches, 106.

Nouel, Etienne, nephew of Cartier, 99.

Orleans, island of, first called by Cartier Isle of Bacchus, 52. Ottawa river, described by Indians to Cartier, 77.

Pillage Bay, called a goodly gulf by Cartier, 46. Pommeraye, Charles de la, with Cartier, 43. Pont Briand, Claude de, with Cartier, 43, 69.

Port Daniel, 30.

Prince Edward Island, supposed by Cartier to be mainland, 27.

Redclyffe, Cartier builds fort at, 99.

'Red Indians' of Newfound-

land, 21.

Roberval, Jean François de la Roque, Sieur de, first viceroy and lieutenant-general of Canada, etc., 94, 105; meets Cartier at Newfoundland, 106: reaches Charlesbourg Royal, 108: attempt to explore the Saguenay, 109.

Saguenay, 46; Cartier first hears the name, 48; Cartier reaches mouth of, 50; massacre of Donnacona's people at, 80, 81.

St Catherine's Haven, named

by Cartier, 13.

of

St Catherine, island of, 17. Ste Geneviève, Mount, 46.

St Lawrence, Cartier ascends, 49, 50, 51.

St Lunario, Bay of, 29. St Peter, Lake, first seen by

Cartier, 67, 68.

St Malo, I; birthplace of Cartier, 5; history of, 5, 6; Cartier sails from, 12, 42, 44; Cartier returns to, 92; Indians baptized at, 93; Cartier leaves on third expedition, 97 : Cartier dies at, 111.

Scurvy, outbreak in Cartier's camp at Stadacona, 85-87. Seven Islands, called by Cartier


Round Islands, 48.

Stadacona, an Indian town, Cartier visits, 54, 78, 80, 97; mode of life of the natives, 82: their use of tobacco, 83.

Taignoagny, taken by Cartier to France, 54, 57-61, 63, 64; again taken to France, 91; baptized at St Malo, 93; dies in France, 97.

Toudamani, Indian foes of Donnacona's tribe, 80.

Tutonaguy, an Indian village, 102.



THE CHRONICLES OF CANADA

Edited by George M. Wrong and H. H. Langton of the University of Toronto

A series of thirty-two freshly-written narratives for popular reading, designed to set forth, in historic continuity, the principal events and movements in Canada, from the Norse Voyages to the Railway Builders.

PART I. THE FIRST EUROPEAN VISITORS

- I. The Dawn of Canadian History
 A Chronicle of Aboriginal Canada
 BY STEPHEN LEACOCK
- 2. The Mariner of St Malo
 A Chronicle of the Voyages of Jacques Cartier
 BY STEPHEN LEACOCK

PART II. THE RISE OF NEW FRANCE

- 3. The Founder of New France
 A Chronicle of Champlain
 BY CHARLES W. COLBY
- 4. The Jesuit Missions
 A Chronicle of the Cross in the Wilderness
 BY THOMAS GUTHRIE MARQUIS
- 5. The Seigneurs of Old Canada
 A Chronicle of New-World Feudalism
 BY WILLIAM BENNETT MUNRO
- 6. The Great Intendant
 A Chronicle of Jean Talon
 BY THOMAS CHAPAIS
- 7. The Fighting Governor
 A Chronicle of Frontenac
 BY CHARLES W. COLBY

The Chronicles of Canada

PART VIII. THE GROWTH OF NATIONALITY

- 28. The Fathers of Confederation
 A Chronicle of the Birth of the Dominion
 BY A. H. U. COLQUHOUN
- 29. The Day of Sir John Macdonald
 A Chronicle of the Early Years of the Dominion
 BY SIR JOSEPH POPE
- 30. The Day of Sir Wilfrid Laurier
 A Chronicle of Our Own Times
 BY OSCAR D. SKELTON

PART IX. NATIONAL HIGHWAYS


31. All Afloat

A Chronicle of Craft and Waterways

BY WILLIAM WOOD

32. The Railway Builders
A Chronicle of Overland Highways
BY OSCAR D. SKELTON

Published by
Glasgow, Brook & Company
TORONTO, CANADA







Date Due

Date Due		
0		
EDITO 40 20173 - R		
NOV 2 U ALIUKW		
=910: N = = 185		
MAR 1 4 RETURN		
EDUC (: 1 4'80		
OCT 1 4 RETURN		
NOV 1 3 PETURN		1
180V I 3 HETURN		

FC 162 C55 Y=002 C=7 LEACOCK STEPHEN 1869=1944 THE MARINER OF ST MALO

39458862 CURR HIST



FC 162 C55 v.2 C. 7 Leacock, Stephen Butler, 1869-1944.

The mariner of St. Malo; COLLECTION 0362024T CURR



